Appendix A

Plates

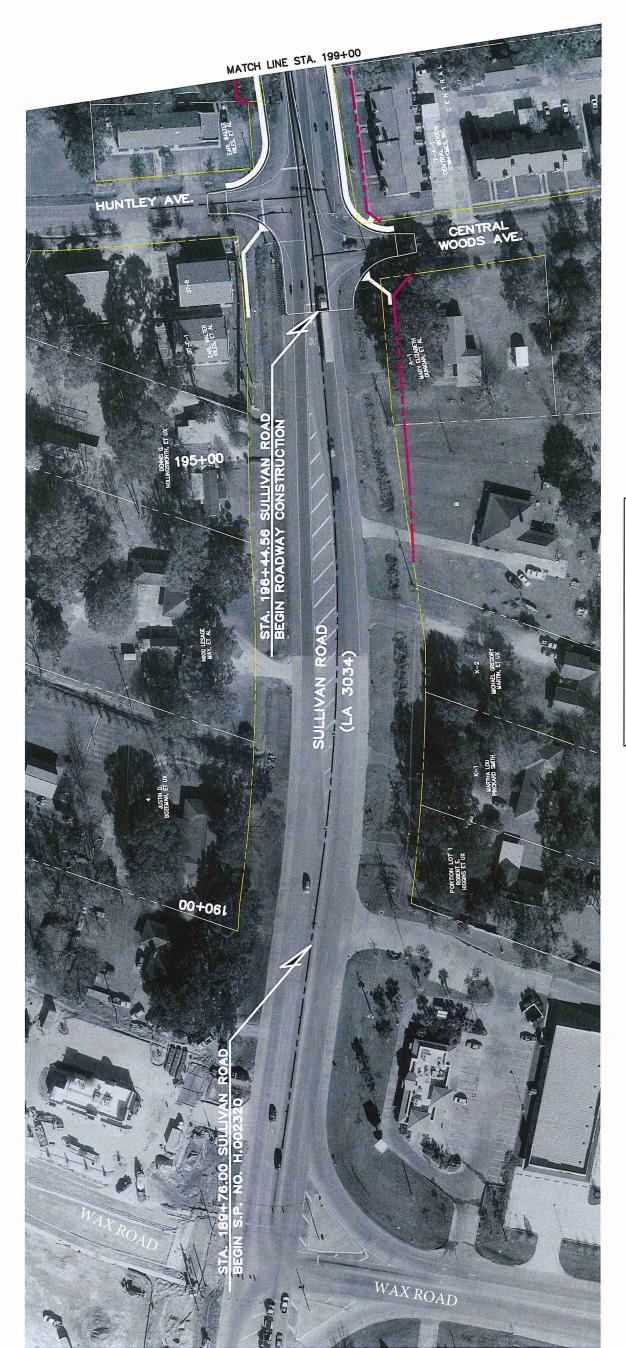


SULLIVAN ROAD (WAX-HOOPER)

TUOYAJ NAJ9







BEFROM STA. 189+76.00 TO 196+44.56 ROADWAY WILL B CONSTRUCTED UNDER C.P. PROJECT NO. 03—CS—C1—OC


150


Scale: 1" = 50 feet


ADOPTED CENTER LINE

LEGEND

	H.002320	STATE	2 OF 5 6/2014		AB.	KENSION DESCRIBLION	DATE	ON.	300	TUOYAJ NAJĄ	THE THE PARTY OF T
8		PROJECT	л. ГОНМАИИ	==					Z. E. S.	(MAX—HOOPER)	
SHEET	EAST BATON ROUGE	нгіяач		СНЕСКЕВ						ŞULLIVAN ROAĘ	










LEGEND











MATCH LINE STA. 212+00
















PROJECTED AND ADOPTED CENTER LINE EXISTING RIGHT OF WAY PROPOSED RIGHT OF WAY PROPEST CONSTRUCTION SERVITUDE PROPOSED BACK OF CURB PROPOSED BACK OF TRAVEL LANE PROPOSED SIDEWALK THROUGH LANE ARROWS

Appendix **B**

Noise Study

Louisiana Department of Transportation and Development

Traffic Noise Impact and Abatement Study

Sullivan Rd Widening (Wax – Hooper) SP# H.002320.2

Route: LA 3034 – Sullivan Road East Baton Rouge Parish





June 2014

Table of Contents

INTRODUCTION	1
PURPOSE & SCOPE	2
DESCRIPTION OF LAND USAGE	4
Current Use	4
Future Use	4
TRAFFIC NOISE MODEL	6
Modeling Procedures	6
Model Validation	
Existing Noise Levels	9
Future No-Build Noise Level	9
Future Build Noise Level	
ANALYSIS OF THE NOISE ABATEMENT METHODS	10
Traffic Management Measures	10
Alteration of Horizontal and Vertical Alignments	10
Construction of Noise Barriers	
Noise Insulation of Public Use or Nonprofit Institutional Structures	11
RECOMMENDATIONS FOR FUTURE ZONING	11
ANALYSIS OF CONSTRUCTION NOISE	11
CONCLUSIONS AND RECOMMENDATIONS	12
Figure 1: Overhead aerial of project area with labeled roadways	3
Table 1: FHWA's Noise Abatement Criteria	
Appendices: Appendix C-1: The LADOTD noise abatement policy. Appendix C-2: TNM inputs. Appendix C-3: TNM model validation results. Appendix C-4: Current model information and results. Appendix C-5: Future No-build model information and results. Appendix C-6: Future Build model information and results. Appendix C-7: Feasibility and Reasonableness Worksheets.	

TRAFFIC NOISE ANALYSIS STATE PROJECT NO.: H.002320.2

Sullivan Road (Wax – Hooper) ROUTE: Sullivan Road PARISH: East Baton Rouge

INTRODUCTION

The planned improvements to the intersection of Hooper Road at Sullivan Road are a part of an improvement project to widen Hooper Road from approximately 750' east of Joor Road to Sullivan Road and Sullivan Road from approximately 635' north of Wax Road to Hooper Road. Hooper Road and Sullivan Road are proposed to be widened to a four lane section with a raised median. The Concept Plan indicates that the lane configuration at the intersection is to remain the same for each approach; however, the westbound left turn lane is proposed to be extended which would eliminate the existing two way left turn between Dame Drive and Sullivan Road.

The proposed project is classified as a Type I Project since additional capacity will be added. Since it is anticipated that federal funding will be used for construction of this project, a traffic noise analysis is mandated by the regulations in the Federal Register under 23 CFR 772. This analysis will be provided to the Federal Highway Administration (FHWA) for approval prior to receiving funding.

This report analyzes noise impacts due to the implementation of the captioned project as well as the projected normal traffic growth. Topics discussed include field measurement, computer modeling and methodology, noise impacts, and abatement methods. Projected noise impacts, based on the data for the existing and proposed conditions, will be discussed. Noise abatement measures are evaluated for areas where impacts are anticipated. Traffic noise impacts are defined by Louisiana Department of Transportation and Development (LADOTD) as noise impacts which occur when the predicted traffic noise levels equal or exceed the LADOTD Noise Abatement Criteria (NAC), or when the predicted traffic noise levels exceed the existing noise levels by 10 dBA. The NAC are presented below in Table 1. If it is determined that there are noise impacts in the project area, then noise abatement methods will be analyzed for reasonability and feasibility. The LADOTD noise abatement policy is provided in Appendix C-1.



Figure 1: Overhead aerial of project area with labeled roadways.

PURPOSE & SCOPE

The purpose of the project is to improve traffic flow and operations on Sullivan Road between Wax Road and Hooper Road. This is to be completed by widening Sullivan Road from 2 lanes to 4 lanes with a raised median.

The purpose of this noise analysis is to examine the noise impacts associated with the addition of a lane to each direction of Sullivan Rd and to examine the reasonability and feasibility of noise abatement methods.

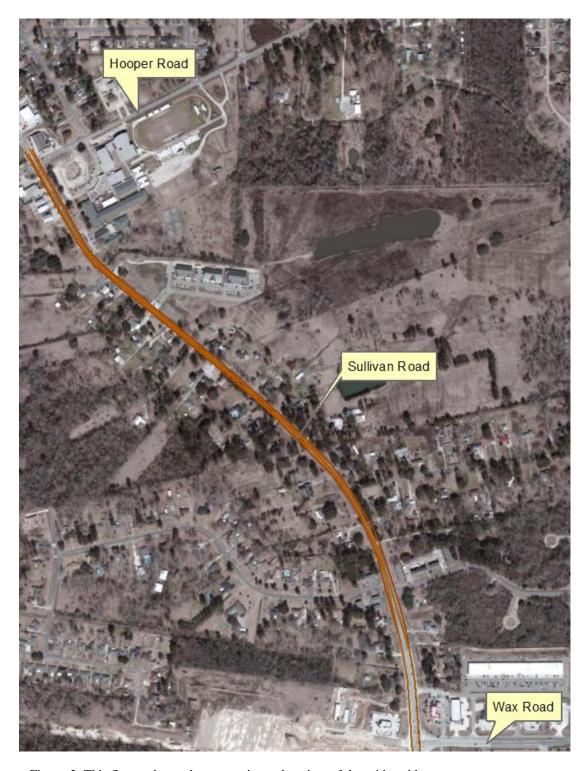


Figure 2: This figure shows the approximate location of the widened lanes.

DESCRIPTION OF LAND USAGE

Current Use

Land usage along the project area consists of a mix of commercial and residential properties, and Central Middle school, located near the northeast end of the project at Hooper Road. There are apartment/ condo communities, as well as a shopping area located along the project area. All units were included in the study. Activity categories for this project are B, C, and E.

Future Use

Future use of the surrounding area will continue to be mixed commercial and residential establishments. All activity categories are expected to remain the same; B, C, and E.

Table 1: FHWA's Noise Abatement Criteria

Activity	Activity	Evaluation	Activity Description	In LA, impact
Category	Leq(H)	Location		occurs when noise level is equal to or greater than the values below
A	57	Exterior	Lands where serenity and quiet are of extraordinary significance and serve an important public need and where the preservation of those qualities is essential if the area is to continue to serve its intended purpose	56
В	67	Exterior	Residential (includes undeveloped lands permitted for residential)	66
С	67	Exterior	Active sport areas, amphitheaters, auditoriums, campgrounds, cemeteries, day care centers, hospitals, libraries, medical facilities, parks, picnic areas, places of worship, playgrounds, public meeting rooms, public or nonprofit institutional structures, radio studios, recording studios, recreation areas, Section 4(f) sites, schools, television studios, trails and trail crossings. (includes undeveloped lands permitted for these activities)	66
D	52	Interior	Auditoriums, day care centers, hospitals, libraries, medical facilities, places of worship, public meeting rooms, public or nonprofit institutional structures, radio studios, recording studios, schools, and television studios.	51
Е	72	Exterior	Hotels, motels, offices, restaurants/bars, and other developed lands, properties or activities not included in A-D or F. (includes undeveloped lands permitted for these activities).	71
F			Agriculture, airports, bus yards, emergency services, industrial, logging, maintenance facilities, manufacturing, mining, rail yards, retail facilities, shipyards, utilities (water resources, water treatment, electrical), and warehousing. Undeveloped lands that are not permitted	N/A N/A
J		<u> </u>	ondo reloped falles that are not permitted	1.1/ <i>E</i> 1

The units for the noise levels are hourly A-weighted sound levels (dBA)

TRAFFIC NOISE MODEL

Modeling Procedures

FHWA Traffic Noise Model 2.5 (TNM) was used to analyze the noise impacts following the *FHWA Highway Traffic Noise: Analysis and Abatement Guide* (FHWA 2011) and the *FHWA Traffic Noise Model User's Guide* (Version 2.5 Addendum) (FHWA 2004). Traffic volume and axle distribution were obtained from the Traffic and Planning Section of LADOTD. Traffic was assumed to increase 3% annually. Traffic speed was modeled at 45 mph for automobiles, trucks, motorcycles, and buses along Sullivan Road.

The TNM model combines traffic flow data with a digital representation of the project corridor to predict noise levels. The Average Daily Traffic counts were provided by the LADOTD's Planning and Programming Section. The data included a vehicle classification breakdown for 2008 year and for the future year of 2030. Peak traffic was predicted to be ten percent of the Average Daily Traffic. Sullivan Road was modeled as two 12' roadways for the existing condition, and four 12' roadways for the build condition.

There are multiple streets and driveways on Sullivan Road along the entire length of the project. This scenario makes a noise barrier ineffective due to the large number of openings and spacing required for the current situation. For this reason, modeling of a barrier was not done, as it would not be reasonable or feasible for construction.

For the TNM model to predict impacts at a certain location there must be a receiver in the area that is exposed to the noise. Seventy two noise receivers were modeled adjacent to the project area. A list of receivers, current noise levels, levels predicted by TNM, and a map of the receiver sites are provided in Appendix C-2

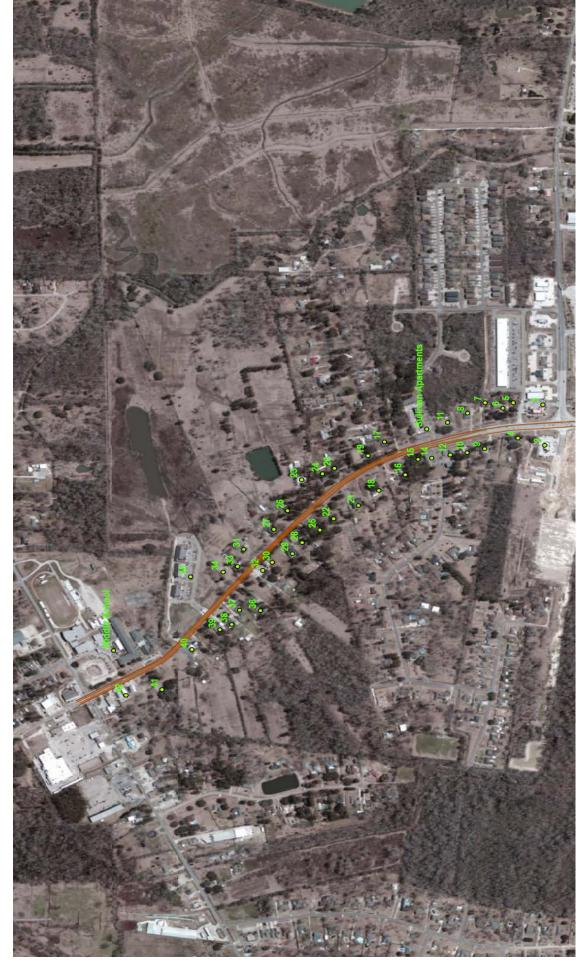


Figure 3: Modeling Method

= Receiver

Numbers shown above correspond with receiver numbers in the TNM tables located in the appendices

Model Validation

The existing noise levels were measured in November 2008 using an Integrating Sound Level Meter (Model 820, by Larson*Davis). This is a Type I sound level meter. The sound level meter was calibrated at the beginning of the trip and rechecked before each measurement. Measurements were taken in fifteen minute intervals and the traffic was manually counted by LADOTD personnel during each interval. The noise measurements were used to represent the hourly Leq and the traffic that was counted during the fifteen minute interval was multiplied by a factor of four to represent hourly traffic volume.

The model was validated by measuring the noise at two locations along the project corridor and comparing the actual measured noise levels to the noise levels predicted by the TNM model. If the measured noise level was within three decibels of the predicted noise level, then the model results will be considered valid. The two measurement locations used for validating the TNM model are near Central Middle School, located in the northeast quadrant of the intersection of Sullivan Road and Hooper Road, and Sullivan Apartments, located in the northeast quadrant of the intersection of Sullivan road and Central Woods Ave.

These locations are shown in Figure 1 within Appendix C-3. Table 2 shows a summary of the validation results and the details of the model validation can be found in Appendix C-3

Table 2: TNM Validation Results.

Site	Time	Measured Leq	Predicted Leq	Difference
		(dBA)	(dBA)	(dBA)
Central Middle School	09:55 am	67	65	2.0
Sullivan Apartments	10:30 am	70	68	2.0

Existing Noise Levels

This simulation predicts which receivers are currently impacted based on the NAC. For a receiver to be impacted it must meet or exceed the NAC criteria. The TNM Model predicted that currently all receptors are impacted except six. The noise levels range from 65.2 dBA to 76.2 dBA. It appears that Sullivan Road is the main contributor to the noise environment for most of the receivers along the project site. Appendix C-4 contains the simulation results for the existing noise levels.

Future No-Build Noise Level

This simulation predicts which receivers will be impacted if the future predicted traffic is forced to travel on the existing road with no improvements. For this simulation, all of the 71 receptors are impacted for the no-build scenario. These noise levels range from 67.1 dBA to 78.1 dBA. It appears that Sullivan Road is the main contributor to the noise environment for all of the receivers along the project site. The results of the future no-build simulation can be found in Appendix C-5.

Future Build Noise Level

This simulation predicts which receivers will be impacted if the future traffic is allowed to travel using the proposed improvements. No barrier was modeled in this scenario as it is not practical for noise abatement. All of the receivers are impacted, with noise levels ranging from 67.4 dBA to 77.5 dBA. It appears that Sullivan Road is the main contributor to the noise environment for all of the receivers along the project site. The results of the future build simulation can be found in Appendix C-6.

Design Scenario	# of Receivers	Receivers impacted	66 dB Contour	71 dB Contour
Existing Condition	71	65	130 '	70 '
Future No Build	71	71	560 '	220 '
Future Build	71	71	560 '	220 '

ANALYSIS OF THE NOISE ABATEMENT METHODS

Traffic Management Measures

Traffic management measures include using traffic control devices, reducing speed limit, restricting vehicle type or time, and assigning a lane for trucks. Traffic control devices are already installed at the intersection of Hooper Road and Sullivan Road, as well as at the intersection of Sullivan Road and Central Woods Ave. Additional signals would increase traffic congestion. Reducing speed limits to reduce noise levels would only be effective if the limits were reduced substantially, which would likely increase traffic congestions and delays. Thus, these measures are not feasible or reasonable.

Alteration of Horizontal and Vertical Alignments

The scope of the project is to widen the existing roadway. Altering the current alignments would most likely result in additional impacts to the surrounding properties. Also, there would be additional costs associated with purchasing right-of-way since there is limited corridor space available. This measure is not considered to be feasible or reasonable.

Construction of Noise Barriers

According to the noise abatement criteria set in the LADOTD Highway Traffic Noise Policy, a noise barrier must be both feasible and reasonable before it can be proposed. The criteria for meeting each requirement is below:

Feasibility includes concerns such as engineering, maintenance, safety, drainage issues and 75% of the first row of receptors achieving at least a 5 dBA reduction in highway traffic noise.

Reasonableness includes achieving the noise reduction design goal, cost effectiveness, and concurrence of benefited receptors. In order to meet the noise reduction goal, at least one receptor must receive an 8 dBA reduction. To be considered reasonable, feasibility requirements must first be met

A noise wall would generally be analyzed for noise abatement effectiveness, but due to the frequent placement of driveways, no noise reduction would occur because of the frequent gaps in wall coverage. Achieving the feasibility criterion of 75% of receivers gaining a 5 dBA reduction, and the reasonableness criterion of an 8 dBA reduction for at least one receiver would not be possible under these circumstances. Thus, these measures are not feasible or reasonable.

Noise Insulation of Public Use or Nonprofit Institutional Structures

No public use or nonprofit institutional structures are located adjacent to the project area; therefore, none were modeled in this analysis.

RECOMMENDATIONS FOR FUTURE ZONING

Approximate locations of the 71 dBA threshold and 66 dBA thresholds are given in order to help the local communities with planning. Under the current conditions, the 66 dBA and 71 dBA thresholds appear to be within existing LADOTD right of way. Under both the Future Build and Future No Build Scenarios, the threshold lines appear to be in near locations. The 71 dBA threshold is approximately 220ft from the centerline of the roadway, and the 66 dBA threshold is approximately 560 feet from the centerline of the roadway.

ANALYSIS OF CONSTRUCTION NOISE

Construction noise is expected to have temporary impacts upon all of the receptors in the area. The particular receivers of concern are the ones located within 500' of the project centerline. It is recommended that all construction operations be restricted to working hours whenever possible.

Abatement measures should be employed whenever possible. All construction equipment such as pumps, compressors, generators, bulldozers, cranes, trucks, etc., should be properly muffled and all motor panels should be closed to reduce the noise impacts. Section 107.14 of the Louisiana Standard Specifications for Roads and Bridges, 2006 edition, and the FHWA Highway Construction Noise Handbook (FHWA-HEP-06-015, August 2006) can be referenced for further details on the sources and abatement of construction noise.

CONCLUSIONS AND RECOMMENDATIONS

There are commercial and residential receivers located adjacent to the project area that will be impacted by noise due to this project. Barrier analysis was not performed as part of this noise study as barriers would not meet criteria for feasibility or reasonableness. Therefore, a noise wall will not be built as part of this project.

Construction noise generated as a result of the proposed project will cause temporary impacts to the sensitive receivers. The construction contractor will minimize noise impacts by adhering to the abatement measures stated in Section 107.14 (Environmental Protection) of the Louisiana Standard Specification for Roads and Bridges, 2006 edition.

Appendix C-1

LADOTD Noise Abatement Policy

STATE OF LOUISIANA



DEPARTMENT OF TRANSPORTATION AND DEVELOPMENT



HIGHWAY TRAFFIC NOISE POLICY

July 2011

TABLE OF CONTENTS

Introduction	1				
Purpose	1				
Definition	2				
Applicability	3				
flic Noise Analysis 4 1. Identification of Existing Land Uses Affected by Noise 4 3. Prediction of Traffic Noise Levels 6 5. Evaluation of Noise Abatement 9 **Reasonableness** 10					
 Identification of Existing Land Uses Affected by Noise 	4				
3. Prediction of Traffic Noise Levels	6				
5. Evaluation of Noise Abatement	9				
Reasonableness	10				
Miscellaneous Provision	13				
Construction Noise 14					
Implementation Plan 14					

INTRODUCTION

This document contains the Louisiana Department of Transportation and Development's (DOTD) policy on highway traffic noise. This policy describes the implementation of the requirements of the Federal Highway Administration (FHWA) noise regulations for Federal-aid projects found in 23 Code of Federal Regulations Part 772 (23 CFR Part 772). DOTD developed this policy in accordance with FHWA regulations and guidance, and FHWA reviewed and approved this policy for implementation.

In the 1972 Federal-aid Highway Act, Congress required FHWA to develop a noise standard for new Federal-aid highway projects. In accordance with 23 United States Code section 109(i) (23 USC 109(i)), FHWA promulgated noise regulations which applied to Federal-aid projects. In June 1995, FHWA mandated that state transportation agencies adopt a written Highway Traffic Noise Policy consistent with the regulations and their June 1995 guidance. DOTD complied, with its first written policy approved by FHWA in August 1996. Since its initial approval, the DOTD highway traffic noise policy has been revised three times, in 1997, 2004 and 2009. Each revision required FHWA review and approval prior to implementation. On July 13, 2010, FHWA published their new noise regulations in the Federal Register and mandated that state transportation agencies rewrite their noise policies to be consistent with the new regulations. The states were given until January 2011 to submit proposed policies for FHWA review. To assist states in rewriting their policies, FHWA published guidance dated June 2010 and revised January 2011 which can be found on FHWA's web site. The effective date of the new regulations is July 13, 2011.

The policy herein contains information on how highway traffic noise impacts are defined, how noise abatement is evaluated, and how noise abatement decisions are made in Louisiana. This policy as written assumes that the noise analyst is familiar with the provisions of the Federal regulation on which this policy is based. If you need further information regarding the policy, contact the DOTD Environmental Section at (225) 242-4502.

PURPOSE

The purpose of this written policy is to outline DOTD's policy and procedures for compliance with the FHWA Noise regulations found at 23 CFR 772.

¹ Access CFR regulations from http://www.gpoaccess.gov/cfr/retrieve.html

² Access Federal Register, Vol. 75, page 39820 from FR Main page at http://www.gpoaccess.gov/fr/index.html

³ Access FHWA noise guidance, regulations, and related material from http://www.fhwa.dot.gov/environment/noise/

DEFINITIONS

Reference is made to the definitions contained in the regulations (23 CFR 772.5). Defined below are some of the terms specifically referenced in the policy or which require additional refinement.

Benefited Receptor - a recipient of an abatement measure, whether impacted or not, receiving 5 dBA or more reduction in the noise level as a result of the proposed abatement.

Common Noise Environment – a group of receptors within the same Activity Category in Table 1 that are exposed to similar noise sources and levels; traffic volumes, traffic mix, and speed; and topographic features.

Date of Public Knowledge - the date of approval of the Record of Decision, Finding of No Significant Impact, or Categorical Exclusion. The date of public knowledge is the date at which the DOTD will no longer be responsible for providing noise abatement for new development which occurs adjacent to the proposed project. Provision of such abatement measures becomes the responsibility of the local communities or private developers.

Design Year – the future year used to estimate the probable traffic volume for which a highway is designed. The design year will normally be 20 years from the projected start of project construction.

Existing Noise Levels – the worst noise hour, resulting from the natural and mechanical sources and human activity, usually present in a particular area.

Leq – the equivalent steady-state sound level which in a stated period of time contains the same acoustic energy as a time-varying sound level during the same period.

Leq(h) – the hourly value of Leq.

Multifamily Dwelling – A residential structure containing more than one residence. Each residence in a multifamily dwelling shall be counted as one receptor when determining impacted and benefited receptors.

Noise Reduction Design Goal – the optimum desired noise reduction determined from calculating the difference between future build noise levels with abatement to future build noise levels without abatement. The noise reduction design goal in Louisiana is 8 dBA.

Permitted – A definite commitment to develop land with an approved specific design of land use activities as evidenced by the issuance of a building permit.

Property Owner – an individual or group of individuals that hold a title, deed, or other legal documentation of ownership of a property or a residence.

Receptor – A discrete or representative location of a noise sensitive area(s), for any of the land uses listed in Table 1.

Residence – a dwelling unit. Either a single family residence or each dwelling unit in a multifamily dwelling.

Statement of Likelihood – A statement provided in an environmental document based on the feasibility and reasonableness analysis at the time the document is being approved.

Traffic Noise Impacts – design year build condition noise levels that approach or exceed the FHWA Noise Abatement Criteria for the future build condition, or design year build condition noise levels that exceed the existing noise levels by 10 dBA. (Approach is defined as 1 dBA less than the FHWA Noise Abatement Criteria.)

Type I Project -

- (1) The construction of a highway on new location; or
- (2) The physical alteration of an existing highway where there is either:
 - (a) Substantial Horizontal Alteration (a project that halves the distance between the traffic noise source and the closest receptor between the existing condition to the future build condition), or
 - (b) Substantial Vertical Alteration (a project that removes shielding therefore exposing the line-of-sight between the receptor and the traffic noise source by altering the vertical alignment of the highway or by altering the topography); or
- (3) The addition of a through-traffic lane. This includes the addition of a through-traffic lane that functions as a HOV, HOT, bus, or truck climbing lane; or
- (4) The addition of an auxiliary lane, except for when the auxiliary lane is a turn lane; or
- (5) The addition or relocation of interchange lanes or ramps added to a quadrant to complete an existing partial interchange; or
- (6) Restriping existing pavement for the purpose of adding a through-traffic lane or an auxiliary lane; or
- (7) The addition of a new or substantial alteration of a weight station, rest stop, ride-share lot or toll plaza.
- *Note that if a project is determined to be a Type I project, then the entire project area as defined in the environmental document is a Type I project.

Type II Project – a proposed project to provide noise abatement on an existing highway. DOTD does not have a Type II program.

Type III Project – a proposed project that does not meet the classification of a Type I or Type II project. Type III projects do not require a noise analysis.

APPLICABILITY

This policy applies to all Federal highway projects in the State of Louisiana; that is, any projects that receive Federal-aid funds or are otherwise subject to FHWA approval.

This policy also applies to the construction of <u>new</u> control of access highways that are funded through DOTD with no FHWA involvement.

Type II programs to provide noise abatement along existing highways are voluntary. DOTD does not have a Type II program; therefore, DOTD will not consider Type II projects.

DOTD will consider and construct barriers when sufficient funds (Federal or State) are appropriated by either State or Federal legislature specific to the construction of a barrier. These legislative mandated barriers may or may not be part of a Type I project. These barriers will be designed in accordance with the legislation as to location, height, and other parameters. If the design parameters are not specified in the legislation, the barrier will be designed to achieve a reasonable noise reduction in accordance with this policy.

This policy shall not prohibit the application of visual screens or security fences. Visual screens and security fences are not eligible for Federal-aid funding as noise abatement.

TRAFFIC NOISE ANALYSIS

The traffic noise analysis will include the steps listed below for each alternative under detailed study. Note that if any segment or component of an alternative meets the definition of a Type I project, then the entire alternative is considered to be Type I and is subject to the noise analysis requirements below.

- **1.** <u>Identification of Existing Land Uses Affected by Noise:</u> The following types of activities and land uses affected by noise from the highway will be identified for analysis:
 - a. <u>Category A</u>: Lands on which serenity and quiet are of extraordinary significance and serve an important public need and where the preservation of those qualities is essential if the area is to continue to serve its intended purpose;
 - b. Category B: residential;
 - c. <u>Category C</u>: active sport areas, amphitheaters, auditoriums, campgrounds, cemeteries, day care centers, hospitals, libraries, medical facilities, parks, picnic areas, places of worship, playgrounds, public meeting rooms, public or nonprofit institutional structures, radio studios, recording studios, recreation areas, Section 4(f) sites, schools, television studios, trails, and trail crossings;
 - d. <u>Category D</u>: auditoriums, day care centers, hospitals, libraries, medical facilities, places of worship, public meeting rooms, public or nonprofit institutional structures, radio studios, recording studios, schools, and television studios;
 - e. <u>Category E</u>: hotels, motels, offices, restaurants/bars, and other developed lands, properties or activities not included in A-D or F;
 - f. <u>Category F</u>: agriculture, airports, bus yards, emergency services, industrial, logging, maintenance facilities, manufacturing, mining, rail yards, retail facilities, shipyards, utilities (water resources, water treatment, electrical), and warehousing; and
 - g. Category G: undeveloped lands that are not permitted.

Justification for the designation of lands as Category A must be submitted to FHWA on a case-by-case basis for concurrence. Justifications will be submitted through the FHWA Division Office to FHWA Headquarters.

2. <u>Determination of Existing Noise Levels</u>: The determination of existing noise levels will be made utilizing field measurements of actual noise levels. A log will be kept noting the time of day, meteorological conditions, calibration results, and any unusual ambient noise sources experienced during each measurement.

Noise measurements will be taken utilizing ANSI Type 1 or Type 2 Sound Level Meters used in accordance with the manufacturer's operations manual. Meters are to be calibrated before and after each measurement. Meters should have valid factory calibration certification. Measurements should be done in accordance with the FHWA publication entitled, "Measurement of Highway – Related Noise," dated May 1996.⁴

Noise measurements will be taken in time intervals no shorter than 15 minutes and no longer than one hour unless alternate intervals are given prior approval by DOTD.

Actual traffic counts will be made during each field measurement. These traffic counts will be categorized according to the following vehicle classes:

Automobiles (A) – all vehicles with two axles and four wheels designed primarily for transportation of nine or less passengers or transportation of cargo.

Medium Trucks (MT) – all vehicles with two axles and six wheels designed for the transportation of cargo.

Heavy Trucks (HT) – all vehicles having three or more axles designed for the transportation of cargo.

Buses (B) – all vehicles designed to carry more than nine passengers.

Motorcycles (M) – all vehicles with two or three wheels and an open-air driver/passenger compartment.

Sites selected for field measurements will receive prior approval of DOTD. These sites will represent noise sensitive receptors in each Activity Category which are likely to be affected by the project. Sites outside of the immediate vicinity of the project may also be chosen to determine the ambient noise levels unaffected by the roadway. For proposed highways on new alignments where no highway currently exists, measurements must be taken at representative receptor locations. Unless specifically approved by DOTD, field measurements will be taken to represent exterior activities only.

Field measurements will be taken at approved sites at peak and off-peak times. Peak hour noise levels will be the hour with the highest noise levels, not necessarily the hour with the highest traffic volumes.

Upon the consent of the Environmental Engineer Administrator, existing noise levels may be determined by utilizing other methodology, including computer models consistent with the current FHWA highway traffic noise prediction model. Traffic characteristics, data, selection of receptor locations, and other input parameters utilized will be at the discretion of DOTD.

-

⁴ Located on web at http://www.fhwa.dot.gov/environment/noise/measurement/measure.cfm

3. <u>Prediction of Traffic Noise Levels:</u> Any traffic noise prediction methodology is approved for use in any traffic noise analysis required by this policy if the methodology used at the time the noise study is consistent with the requirements of 23 CFR 772.9.⁵

Report predicted noise levels in the noise report and related documents in the same format as reported by the model used.⁶

To validate model results, it is necessary to compare the noise levels measured in the field to the noise levels predicted by the model using the roadway parameters and traffic data collected in the field. If the modeled results are within 3 dBA of the measured noise levels, no further action is required, and the model can be used to determine future noise levels. If the modeled results are not within 3 dBA of the measured noise levels, then further investigation is warranted into the reason(s) for the discrepancy prior to using the model to determine future noise levels.

In predicting noise levels and assessing noise impacts, traffic characteristics that will yield the worst hourly traffic noise impact on a regular basis for the design year will be used. The period with the highest sound levels may not be at the peak traffic hour but instead, during some period when traffic volumes are lower but the truck mix or vehicle speeds are higher.

Future noise levels will be based on modeling results utilizing data for the design year. This data, including traffic volumes, composition and speed, other reasonably foreseeable development, and the implementation of other transportation projects, will be based on accepted engineering practice and local planning assumptions.

4. <u>Determination of Traffic Noise Impacts</u>: Traffic noise impacts occur when the future (predicted, design year, build condition) noise levels *approach or exceed* the FHWA Noise Abatement Criteria, or when the future (predicted, design year, build condition) noise levels exceed the existing noise levels at any sensitive receptor by 10 dBA. FHWA requires that the States define *approach* as at least 1 dBA below their Noise Abatement Criteria.

⁵ The approved model in effect on July 13, 2011, the effective date of the regulations, is FHWA TNM version 2.5. When running the TNM 2.5 model, average pavement type must be used for prediction of future noise levels unless FHWA approves use of another type.

⁶ The current approved model, TNM, reports results in tenths, a decimal format (##.#).

FHWA Noise Abatement Criteria Hourly A-weighted Sound Level decibels (dBA)

ACTIVITY CATEGORY	ACTIVITY LEQ (H)	EVALUATION LOCATION	ACTIVITY DESCRIPTION	In Louisiana,
				IMPACT OCCURS
				WHEN N OISE
				Level <u>is equal</u>
				TO OR GREATER
				THAN THE
				VALUES BELOW*
A	57	Exterior	Lands on which serenity and quiet are of extraordinary significance and serve an important public need and where the preservation of those qualities is essential if the area is to continue to serve its intended purpose.	56
В	67	Exterior	Residential (includes undeveloped lands permitted for residential).	66
С	67	Exterior	Active sport areas, amphitheaters, auditoriums, campgrounds, cemeteries, day care centers, hospitals, libraries, medical facilities, parks, picnic areas, places of worship, playgrounds, public meeting rooms, public or nonprofit institutional structures, radio studios, recording studios, recreation areas, Section 4(f) sites, schools, television studios, trails, and trail crossings. (Includes undeveloped lands permitted for these activities).	66
D	52	Interior	Auditoriums, day care centers, hospitals, libraries, medical facilities, places of worship, public meeting rooms, public or nonprofit institutional structures, radio studios, recording studios, schools, and television studios.	51
E	72	Exterior	Hotels, motels, offices, restaurants/bars, and other developed lands, properties or activities not included in A-D or F. (Includes undeveloped lands permitted for these activities).	71
F			Agriculture, airports, bus yards, emergency services, industrial, logging, maintenance facilities, manufacturing, mining, rail yards, retail facilities, shipyards, utilities (water resources, water treatment, electrical), and warehousing.	n/a
G			Undeveloped lands that are not permitted.	n/a

^{*}These values are consistent with the FHWA's requirement for consideration of traffic noise impacts 1 dBA below their noise abatement criteria.

The noise analysis must include analysis for each type of receptor present in the study area. Noise contour lines shall not be used to determine noise impacts, but noise contour lines can be used for project alternative screening or for land use planning purposes.

In determining and abating traffic noise impacts, primary consideration is to be given to exterior areas of frequent human use. Examples of possible receptor locations for residential receivers are patios, courtyards, front or back yard, pool areas, etc. Generally, the receptor location which lies between the noise source and the receiver is chosen as the location to model. If the circumstances of a particular receiver are atypical, contact the DOTD Environmental Section Coordinator for guidance.

In determining the number of receptors impacted/benefited, the number will include all dwelling units (i.e., owner-occupied, rental units, mobile homes, etc.). Each unit in a multifamily building is counted as one receptor.

For hotels, motels, offices, and other developed lands, receptor locations will be sited at outdoor areas of frequent human use such as patios, courtyards, pool areas, locations of outdoor seating, etc.

For parks and recreational areas, model each designated use area as a receptor location. For example, the park may have ball fields, basketball courts, playground equipment, tennis courts, picnic area, pool, etc. Each of these specific activity areas would be modeled to determine noise impact at each of these locations.

In those situations where there are no exterior activities to be affected by the traffic noise, or where exterior activities are far from or physically shielded from the roadway in a manner that prevents an impact on exterior activities, the interior criterion, Activity Category D, shall be used as the basis of determining noise impacts. An indoor analysis shall only be done after exhausting all outdoor analysis options. Interior noise level predictions may be estimated by using the information in Table 6 of FHWA's guidance document entitled, "Highway Traffic Noise: Analysis and Abatement Guidance," dated June 2010 and revised January 2011.

When applying the interior criterion, consideration is given to the impact and abatement of interior rooms facing the roadway that are occupied frequently with a use that would benefit from a reduction in noise. For example, a classroom, prayer room, or meeting room would benefit from a reduction in noise, but a storage room or boiler room would not. When determining the cost for reasonableness, one building is one receptor, although multiple rooms may be insulated or provided noise reduction windows.

For Category F, no highway noise analysis is required under 23 CFR 772.

For Category G, if the undeveloped land is not permitted for development by the date of public knowledge, the noise levels are determined in accordance with 23 CFR 772.17(a) and results are documented in the environmental document.

⁷ On-line guidance available at FHWA website, http://www.fhwa.dot.gov/environment/noise/regulations_and_guidance/analysis_and_abatement_guidance/

5. Evaluation of Noise Abatement: When traffic noise impacts are identified, noise abatement shall be considered and evaluated for *feasibility* and *reasonableness*. Traffic noise impacts will be determined and alternative noise abatement measures analyzed by giving weight to the benefits and cost of abatement, and to the overall social, economic and environmental impacts.

In abating traffic noise impacts, primary consideration is given to exterior areas where frequent human use occurs and a lowered noise level would be of benefit.

The noise abatement measures listed below may be incorporated into Type I Federal or Federalaid projects to reduce traffic noise impacts.

- (1) Construction of noise barriers, including acquisition of property rights, either within or outside the highway right-of-way. Landscaping is not a viable noise barrier;
- (2) Traffic management measures (e.g., traffic control devices and signing for prohibition of certain vehicle types, time-use restrictions for certain vehicle types, modified speed limits and exclusive lane designations);
- (3) Alteration of horizontal and vertical alignments;
- (4) Acquisition of property rights (predominantly unimproved property) to serve as a buffer zone to preempt development which would be adversely impacted by traffic noise;
- (5) Noise insulation of Activity Category D land use facilities listed in Table 1. Post-installation maintenance and operational costs for noise insulation are not eligible for Federal-aid funding.

Feasibility:

For a noise barrier to be considered acoustically feasible, 75% of the first row of impacted receptors adjacent to the barrier must achieve at least a 5 dBA reduction in highway traffic noise.

Other feasibility factors that will be considered are safety, barrier height, topography, drainage, utilities, maintenance of the abatement measure, and access to adjacent properties.

DOTD will not build noise barriers that it considers unsafe to the traveling public or adjacent properties. Topography and drainage may impact the design of the barrier or make the barrier unfeasible to construct. Utilities may render a barrier unfeasible when a conflict between the utility and barrier exists and the utility cannot be moved or cannot be moved without creating other insurmountable problems. (Note that the cost to relocate a utility will be added to the cost of the barrier when the relocation is necessary for the construction of the barrier. If this relocation cost is large, the barrier, although feasible, may become unreasonable due to cost.) DOTD must be able to access the barrier for maintenance purposes. If access cannot be obtained, the barrier is unfeasible. When access to adjacent properties must be maintained, a barrier may be unfeasible if it cannot be designed to provide the needed access. Noise barriers

that block existing driveways are considered unfeasible; however, there may be situations whereby the property owners agree in writing to forfeit their access eliminating this concern. Situations may arise whereby access is needed for seasonal activities such as maintenance or management of adjacent properties. These situations will be considered on case by case basis.

Noise barriers on bridges are limited to a maximum height of 14 feet, measured from top of noise barrier to bridge slab. Costs associated with mounting the barrier to the bridge, including the cost to modify the bridge structure to support the barrier, will be added to the cost of the barrier for determining reasonableness.

Reasonableness:

For abatement measure to be considered reasonable all of the following three criteria must be met: (a) achievement of the noise reduction design goal, (b) cost effectiveness, and (c) concurrence of benefited receptors.

- (a) Noise Reduction Design Goal: When noise abatement measures are being considered, every effort will be made to obtain a substantial noise reduction of at least 8 dBA. At a minimum, at least one receptor must receive an 8 dBA reduction for the noise abatement system to be reasonable. For noise barriers meeting the abovementioned criteria, the height and length of the barrier will be optimized using the cost/benefited receptor ratio.
- (b) Cost Effectiveness: The cost estimate of the noise abatement measure (including but not limited to the costs of real estate acquisition, construction servitude or utility relocation) should be equal to or less than \$35,000 per benefited receptor. The unit cost used to estimate the cost of likely barriers will be updated regularly (at least every five years) and published on DOTD's web site. The final analysis regarding cost effectiveness will occur during design when more detail information is available regarding the cost of the barrier system, and
- (c) Consideration of Viewpoints: As part of the NEPA public involvement process, viewpoints from the community, including benefited receptors, will be solicited for all aspects of the project, including noise impacts and abatement. Public Involvement will be tailored to the project. If no relevant objections to the proposed noise abatement are made at this level of public involvement, this criterion is deemed met and abatement considered reasonable from the viewpoint of benefited receptors. If relevant objections are identified, a follow-up solicitation will occur with property owners and residents of the benefited receptors. The abatement measure will be considered reasonable from the viewpoint of benefitting receptors if 50% or more of the responses received are positive. Follow-up coordination with benefited receptors may occur during the design stage when more detail information is available regarding barrier design.

Follow-up Coordination with Benefited Receptors during Final Design

For noise barriers, the most common type of abatement, the Department will contact benefited receptors when the barrier design changes substantially from what was presented in the NEPA document. The abatement measure will be considered reasonable from the viewpoint of benefitting receptors if 50% or more of the responses received are positive.

To ascertain desires, property owners and residents may be invited to attend a meeting specifically to discuss the proposed barrier, or they may be asked to complete a survey (paper, electronic, phone, etc.). Contact may be made through a variety of means such as in person, letters, flyers left at the receptor site, public notices, web sites, phone calls, emails or other reliable means or combination of means. Names and/or addresses may be obtained from the tax assessor's roll, clerk of court records, neighborhood associations, local government databases, reliable internet sources, or other reliable sources or combination of sources. Those who do not respond as requested will be deemed as not interested in the barrier. DOTD will give more weight to the desire of the property owner than to the desire of the lessee. (When conflicting responses are received, DOTD will consider the property owner's response over that of the lessee's.)

The criteria above must be met collectively for a noise abatement measure to be deemed reasonable. Failure to achieve all criteria collectively will result in the noise abatement measure being deemed not reasonable. During stage 1 of project development (NEPA stage), the analysis will identify noise abatement measures that are likely to be incorporated into the project's design. The final determination of any proposed noise abatement measure will be made during the design stage. During the design stage, only abatement measures identified in stage 1 as likely will be reevaluated for reasonableness. If the decision to provide an abatement measure changes during final design, the Department will inform the public.

The following optional factors are considered when determining justification for additional cost allowances to an already determined reasonable barrier:

date of development (implementation requires public outreach),
 Favorable consideration will be given to <u>residential</u> developments that existed prior to the initial construction of the highway. (This factor applies to projects along existing highways and not to new alignments.)

Residential development existed prior to the original construction of the highway	Added to Reasonableness Criteria (b)
No	\$0
Yes	\$2,000

• changes between existing and future build-conditions,
Favorable consideration will be given to impacted receptors that experience future build
noise levels that are 30 dBA more than future no-build noise levels.

Incremental Increase in Noise Level Between the Future No- build and the Future Build Noise Levels Before Noise Abatement	Added to Reasonableness Criteria (b)	
Less than 30 dBA	\$0	
30 dBA or greater	\$2,000	

exposure to higher absolute highway traffic noise levels,
 Favorable consideration will be given to impacted receptors that have predicted future noise levels above 76 dBA

Predicted Future Build Noise Level Before Noise Abatement	Added to Reasonableness Criteria (b)
66-75 dBA	\$0
76-79 dBA	\$1,000
80 dBA or greater	\$2,000

and

use of noise compatible planning concepts by the local government,
 Favorable consideration will be given to areas that have noise compatible (relevant to highway noise) zoning requirements in place that include the project area.

Noise compatible zoning in place for study area	Added to Reasonableness Criteria (b)
No	\$0
Yes, in place for 1 to 2 years	\$1,000
Yes, in place for 2 or more years	\$1,500

DOCUMENTATION

The noise study report will document the results of the noise study. This report may be a standalone document incorporated into the NEPA document by reference, or it may be included in the appendix of the NEPA document.

Before adoption of a Final Environmental Impact Statement, Finding of No Significant Impact, or Categorical Exclusion, for Federal-aid projects, the DOTD will identify noise abatement measures which

are both reasonable and feasible and <u>likely</u> to be incorporated in the project. The statement of likelihood included in the environmental document will give the locations and physical description of the noise abatement measures as well as explain that the final recommendation will be determined during final design with input from benefited receptors. The DOTD will also identify noise impacts for which no apparent solution is available.

MISCELLANEOUS PROVISIONS

Third party funding is not allowed if the funding is required to make the abatement measure feasible or reasonable. Third party funding is acceptable to make functional enhancements such as absorptive treatment, access doors, or aesthetic enhancements to a noise abatement measure already determined to be both reasonable and feasible.

DOTD allows the use of either absorptive or reflective barriers. DOTD generally assumes reflective barriers in its noise analyses. This does not preclude the use of absorptive barriers or absorptive treatments. For example, a contractor may be given the option of using any barrier system on the Qualified Products List (QPL)⁸ for construction. The QPL includes both reflective and absorptive systems. Therefore, the contract may choose either an absorptive or a reflective system as long as the system is on the QPL. Using an absorptive barrier when a reflective barrier was assumed for modeling purposes is not considered a substantial change in design for the purposes of soliciting viewpoints of benefited receptors. Note that decorative features often requested for visual enhancements may preclude use of absorptive treatments or some QPL barrier systems. If separate absorptive treatments are requested, the cost for the treatment will be added to the cost of the barrier system to determine reasonableness. If the additional absorptive treatment increases the cost above the maximum cost/benefited receptor value, it will not be considered for implementation unless the optional reasonableness factors apply. Use of absorptive barriers or treatments on a project is discretionary.

Cost averaging is used when a common noise environment exists. Common noise environments occur when the traffic mix and speeds are the same. For instance, a common noise environment could occur along a road segment between interchanges on a controlled access highway if the traffic speed is constant. Application requires that no single common noise environment exceeds \$70,000/benefited receptor and that collectively all common noise environments being averaged do not exceed \$35,000/benefited receptor.

<u>Information for Local Officials</u>: In an effort to prevent future traffic noise impacts on currently undeveloped lands, DOTD will inform local officials, within whose jurisdiction the highway project is located, of the best estimation of future noise levels for both developed and undeveloped lands or properties in the immediate vicinity of the project and information that may be useful to local communities to limit future land development to that which will be compatible with anticipated highway noise levels.

A copy of the environmental document (with included noise study) and/or noise study report (if one is prepared) will be provided to local officials upon approval of the environmental document. Local

⁸ QPL 69, Noise Reduction Systems (Noise Barriers), can be found at http://www.dotd.la.gov/highways/construction/lab/qpl/tableofcontents.shtml

officials or agencies, which may have jurisdiction, include the Mayor's office, city/town/parish council, parish police jury, and metropolitan planning organization, as applicable.

Construction Noise: The following general steps are to be performed for all Type I projects:

a. Identify land uses or activities that may be affected by noise from the construction of the project. The identification is to be performed during the project development studies.

b. Determine the measures that are needed in the plans and specifications to minimize or eliminate adverse construction noise impacts to the community including alternate designs to keep noise levels to a minimum (e.g. the use of drilled shafts vs. driven piles in noise sensitive areas). This determination will include a weighing of benefits achieved and the overall adverse social, economic, and environmental effects and costs of abatement measures.

c. Incorporate the needed abatement measures in the plans and specifications, as appropriate.

When practicable, DOTD will construct any permanent noise abatement measures as the first phase of a highway construction project to abate construction noise impacts of subsequent phases of the same project.

Revision: DOTD may revise this policy as necessary to keep current with the state-of-the-art technology, legislation, regulation, and guidance, as well as construction cost indices in the fields of highway traffic noise prediction, impact, and abatement.

The unit cost used in the noise analysis for determining reasonableness of noise abatement measures will be updated regularly at least every five years. It is the responsibility of the analyst to ensure that they are using the correct unit cost. Contact the DOTD Environmental Coordinator for more information.

Revisions to this policy affecting Federal or Federal-aid projects must be concurred with by the FHWA prior to adoption.

DOTD and FHWA are not responsible for notification of revisions to this policy. Inquiries as to the latest revision that may be applicable should be made in writing to:

Environmental Engineer Administrator Louisiana Department of Transportation and Development Post Office Box 94245 Baton Rouge, Louisiana 70804-9245

<u>Implementation Plan</u>: This policy will become effective July 13, 2011. It will apply to all projects started on or after the above effective date, and to all projects currently being evaluated pursuant to NEPA that do not have a completed noise study. A noise study is deemed completed if it was reviewed and commented on by DOTD and/or FHWA and considered final.

⁹ The FHWA Roadway Construction Noise Model (FHWA RCNM) may be used to model construction noise at a sensitive receptor. For highly complex and controversial projects in urban areas, the "Highway Construction Noise: Measurement, Prediction and Mitigation" (HICNOM) method may be used, but requires specific input.

For noise studies performed under past policies: If, during later stages of project development, changes occur that affect only a portion of the project requiring a reevaluation of the noise study for that portion, the policy in effect at the time of the original study will be applicable. When these situations arise, DOTD will consult with FHWA Division office on the project specific issues to ensure that FHWA is in agreement.

TNM Inputs




H.002320 Sullivan Rd Widening speed limit: 45

anes)	ADT (vpd)	Peak Flow (+10%)	Flow in Each Direction (Peak Flow / 2)	TNM Input Flow (vph)	TNM Input Flow (vph)
Vehicles per Hour 20383 849 Vehicles per Hour 20383 849 2008 2032 no build 2032 Build (4 lanes) 356 551 275 356 551 275 4 6 3 549 849 4 549 849 425 Vehicle Type Percent 4 1 0.67% 4 4 1.00% 425 549 849 425 Vehicle Type Percent 4 5 44.33% 425 5 4.53% 425 5 4.53% 425 6 1.19% 453% 6 1.19% 453% 7 0.09% 3.18% 9 21.93% 425 10 1.07% 410.02% 11 0.05% 425% 12 0.041% 0.05% 13 0.05% 0.05	026	76367	13184	2 lanes	4 lanes
Vehicles per Hour 2032 no build 2032 build (4 lanes) 2008 2032 no build 2032 build (4 lanes) 356 551 275 49 75 38 135 209 105 5 8 4 5 849 425 Vehicle Type Percent 4 1 0.67% 425 2 44.33% 425 3 20.52% 425 4 1.00% 425 5 4.53% 425 6 1.19% 425 7 0.09% 425 8 3.18% 425 9 1.19% 100% 9 21.93% 100% 10 1.07% 100% 11 0.76% 100% 13 0.35% 100.02%	090	40766	20383	849	
Vehicles per Hour 2008 2032 no build 356 551 49 75 135 209 549 8 549 849 2 44.33% 3 20.52% 4 1.00% 5 4.53% 6 1.19% 6 1.19% 7 0.09% 8 3.18% 9 21.93% 10 1.07% 11 0.75% 13 0.35%	090	40766	20383		425
2008 2032 no build 356 551 49 75 135 209 5 8 4 6 549 849 1 0.67% 2 44.33% 3 20.52% 4 1.00% 5 4.53% 6 1.19% 6 1.19% 7 0.09% 8 3.18% 9 2.1.63% 10 1.07% 11 0.75% 13 0.35% 13 0.05%			er Hour		
356 551 49 75 135 209 5 8 4 6 549 849 Vehicle Type Percent 2 44.33% 3 20.52% 4 1.00% 6 1.19% 6 1.19% 9 21.93% 9 21.93% 10 1.07% 11 0.75% 13 0.35% 13 0.041% 13 0.050%	EAR		2032 no build	2032 Build (4 lanes)	
49 75 135 209 5 8 4 6 549 849 Percent 1 0.67% 4 1.00% 4 1.00% 5 4.53% 6 1.19% 6 1.19% 7 0.09% 9 21.93% 10 1.07% 11 0.75% 13 0.35% 13 0.35%	nobiles	356	551	275	
135 209 5 8 8 4 6 849 Vehicle Type Percent 2 44.33% 3 20.67% 4 1.00% 4 1.00% 6 1.19% 6 1.19% 7 0.09% 8 3.18% 9 21.93% 10 1.07% 11 0.75% 13 0.35% 13 0.02%	n Trucks		75	38	
549 8 Vehicle Type Percent 1 0.67% 2 444.33% 3 20.52% 4 1.00% 5 4.53% 6 1.19% 6 1.19% 9 21.93% 9 21.93% 10 1.07% 11 0.75% 13 0.35% 13 0.05%	, Trucks		209	105	
4 6 549 849 Vehicle Type Percent 1 0.67% 2 44.33% 3 20.52% 4 1.00% 5 4.53% 6 1.19% 7 0.09% 8 3.18% 9 21.93% 10 1.07% 11 0.75% 13 0.35% 13 0.35% 13 0.000% 13 0.000%	rses	5	8	4	
Vehicle Type Percent 1 0.67% 2 44.33% 4 1.00% 5 4.53% 6 1.19% 7 0.09% 8 3.18% 9 21.93% 10 1.07% 11 0.75% 13 0.35% TOTAL 100.02%	rcycles	4	9	8	
ed.	TAL	549	849	425	
		Vehicle Type	Percent		
			%/9'0		
		2	44.33%		
		3	20.52%		
		4	1.00%		
		5	4.53%		
		9	1.19%		
		7	%60.0		
		**************************************	3.18%		
		6	21.93%		
		10	1,07%		
			0.75%		
		12	0.41%		
		13	0.35%		
		TOTAL	100.02%		

		ا ا	15 minute intervals				
date	time	CT	י וווווחוב וווובו אמוז				
11/5/20013	10:30 apartments northbound hourly	10:30 eents id hourly	southbound hourly	10:00 middle school northbound hourly s	:00 51 y southbound hourly	northbound hourly southbound hourly northbound 15 mins southbound 15 mins	bound 15 mins
Traffic Data Heavy Truck		0		12	16		
Medium Truck Passenger Car		508		0 040	20 488 7	122	128
Bus Motorcycles totals		0 0 512		4 0 656	532 528	133	132
noise meter reading		70.3		Ţ.	6.99		
(dBa)							

model validation done using apartment measurements as the traffic volume was higher at this site

Model Validation Results



=
_0
₽
10
۳.
70
>
-
<u></u>
×
2
-
0
Ň
'n
S
'n
023
023
023
25\H.0023
M25\H.0023
NM25/H.0023
VM25/H.0023
NM25/H.0023

RESULTS: SOUND LEVELS							Ĭ)02320 Su	livan Roa	H.002320 Sullivan Road Widening				
LADOTD								5 June 2014	4					
Nina McDaniel								TNM 2.5	TNM 2.5	и С			_	
RESULTS: SOUND LEVELS								Calculate		6.2				
PROJECT/CONTRACT:	H.002	H.002320 Sulliv	van Ro	an Road Widening	Вu									· · · · · · · · · · · · · · · · · · ·
RUN:	Sulliv	Sullivan Model		tion		/40								
BAKKIEK DEVIGN:	N N	INPUT HEIGH	2			******			Average	Average pavement type shall be used unless a State hirhway areney substantiates the use	e shall be u v surbstanti	ised unles	us d	
ATMOSPHERICS:	68 de	68 deg F, 50%	Æ			V44480804			of a diffe	of a different type with approval of FHWA	approval c	f FHWA.) 1	
Receiver		A THE REST AND A PARTY AND A SECOND ASSESSMENT OF THE PARTY AND A	A STANSON OF STREET					SECOND DATE OF THE PARTY OF THE	The section of the se			400		AND THE PROPERTY OF THE PROPER
Name No.	#DUs	Existin	5	No Barrier	o describitors tales and confidence of the confi				To the second se	With Barrier			<u> </u>	
		LAeq1h	····	LAeq1h		Increa	Increase over existing	existing	Type	Calculated	Noise Reduction	duction		
			ပိ	Calculated	Crit	Calculated	lated	Crit'n Sub'l Inc	Impact	LAeq1h	Calculated	gogl p	Calcul	Calculated
						***********							8	
		dBA	dBA	¥	dBA	90		фB		dBA	dВ	age GB	eg G	
Receiver2	7	-	0.0	65.9		99	629		0	62.9	O	0.0	8	8.0
Receiver3	സ	1	0.0	67.2		99	67.2		10 Snd Lvl	67.2	2	0.0	80	-8.0
Receiver4	4	4	0.0	69.1		99	69.1		10 Snd Lvl	69.1		0.0	80	8.0
Receiver5	гO	-	0.0	65.4		99	65.4	AND	10	65.4	4	0.0	80	0,8-
Receiver6	9	_	0.0	65.0		99	65.0		10	65.0	0	0.0	ထ	-8.0
Receiver7	7		0.0	63.7		99	63.7		10	63.7	7	0.0	00	0.8÷
Receiver8	00	-	0.0	65.7		99	65.7		10	65.7	7	0.0	00	0.8
The state of the s	ര	-	0.0	67.2		99	67.2				2	0.0	8	-8.0
The state of the s	10	_	0.0	69.1		99	69.1		10 Snd Lvl	69.1	-	0.0	8	-8.0
	-	-	0.0	68.0		99	68.0		10 Snd Lvl		0	0.0	8	68.0
	12	_	0.0	69.8		99	8.69		10 Snd Lvl		80	0.0	ထ	-8.0
artments	13	ထ	70.3	67.9		99	-2.4		10 Snd LvI	67.9	ō.	0.0	80	-8.0
- 1 man Andrewski de service de Andrewski de Carrier (1 cm - 1 cm	4	_	0.0	68.3		99	68.3			68.3	က	0.0	ထ	-8.0
	15	•	0.0	69.4		96	69.4		10 Snd LvI		4	0.0	œ	-8.0
	16	-	0.0	66.2		99	66.2		10 Snd Lvl	66.2	N.	0.0	80	-8.0
	17	~	0.0	69.1		99	69.1	T T T T T T T T T T T T T T T T T T T	10 Snd Lvl	69.1		0.0	80	-8.0
	18	~	0.0	64.6		99	64.6		01	64.6	9	0.0	00	-8.0
Receiver19	19	4	0.0	68.2		99	68.2		10 Snd Lv	68.2	N	0.0	8	-8.0
Receiver20	20		0.0	69.4		99	69.4	The second secon	10 Snd Lvl	69.4	4	0.0	œ	-8.0
Receiver21	21	-	0.0	66.2	a company of the comp	99	66.2		IO Snd LvI	66.2	2	0.0	80	-8.0
Receiver22	22	<u> </u>	0.0	65.5		99	65.5		10	65.5	Ω.	0.0	80	-8.0
To any open or an extra state of the state o	23	_	0.0	64.9		99	64.9		10	64.9	0	0.0	æ	9.0
W. J.	24	_	0,0	67.2		99	67.2		10 Snd LvI	67.2	7	0.0	00	-8.0
Receiver25	25	_	0.0	66.4		99	66.4		Snd LvI	66.4	4	0.0	80	9.0°

RESULTS: SOUND LEVELS					H.002	320 Sulli	H.002320 Sullivan Road Widening	denina			
Receiver26	. 56	0.0	70.1	99	70.1	10	Snd Lvl	70.1	0.0	80	-8.0
Receiver27		0.0	6.69	ļ ,	6.69	10	Snd LvI	6.69	0.0	00	0.00
Receiver28	28	0.0			67.6	10	1	67.6	0.0	80	φ. Ο.
Receiver29	. 29	0.0	68.1	99	68.1	10	Snd LvI	68.1	0.0	0	-8.0
Receiver30	30	0.0			0.69	10		0.69	0.0	8	0.8
Receiver31	31	0.0		ALL 1. Valentamentamentament	68.2	10	2	68.2	0.0	80	φ Ο
Receiver32	32	0.0			71.2	10	Snd Lvl	71.2	0.0	80	-8.0
Receiver33	33	0.0	a a commence de co		70.3	10	1	70.3	0.0	80	0.8
Receiver34	34	0.0			67.7	10	Snd Lvi	67.7	0.0	80	ص 0.
Receiver35	35	0.0			59.2	10	-	59.2	0.0	80	9.0
Receiver36	36	0.0	A STATE OF THE STA		63.5	10		63.5	0.0	-80	-8.0
Receiver37	37	0.0			67.0	10	Snd LvI	67.0	0.0	80	9.0
Receiver38	38	0.0			65.5	10	Linear	65.5	0.0	æ	-8.0
Receiver39	39	0.0			66.7	10	Snd Lvl	66.7	0.0	80	-8.0
Receiver40	40	0.0		99	70.1	10	Snd Lvl	70.1	0.0	0	8
Receiver41	41	0.0		The second secon	64.6	10		64.6	0.0	80	ص 9.0
Receiver42	42	0.0	68.4	99	68.4	10	Snd Lvl	68.4	0.0	80	-8.0
Middle School	43	6.99	64.9		-2.0	10		64.9	0.0	80	-8.0
Dwelling Units	# DOs	Noise Red	Reduction					And the state of t	Applications of the control of the c		
		Min	Avg	Max							
		8	dB dB	æ							
All Selected	49										
All Impacted	36	0.0	0.0	0.0							
All that meet NR Goal	0										

Existing Condition Model Results

H.002320 Sullivan Road Widening

18 June 2014

LADOTD Nina McDaniel						18 June 2014 TNM 2.5	014					
RESULTS: SOUND EVELS						Calculate	Calculated with TNM 2.5	2.5				
PROJECT/CONTRACT: RUN: BARRIER DESIGN:	H.00 Sulii	H.002320 Sullivan Road Wid Sullivan Existing conditions INPUT HEIGHTS	H.002320 Sullivan Road Widening Sullivan Existing conditions INPUT HEIGHTS	פֿ			Average	avement type	Average pavement type shall be used unless	unless		
ATMOSPHERICS:	989	68 deg F, 50% RH	_				a State hi	ghway agency ent type with	a State highway agency substantiates the use of a different type with approval of FHWA.	the use		
Receiver		(T		And the second s							And the second s	
Name	No. #DUS	S Existing	No Barrier	THE ROLL OF THE PARTY OF THE PA	TOUCH CONTRACTOR	or ovieting	Tuno	With Barrier	Notes Dod seite	44		
		<u> </u>	Calculated	Critin	Calculated		Impact	LAeq1h	Calculated	Goal	Calculated minus	pe
		dBA	dBA	dBA	ВВ	дB		dBA	8	дB	др ДВ	İ
Receiver2	2	0.	7.07		66 7	1 10.7	10 Snd LvI	70,	7 0.0		8	φ
Receiver3	m	1 0.0	72.4			72.4	10 Snd LvI	72.4	· Vi mirk mark mark mark mark mark mark mark ma	and a second self-definition on the	60	-8.0
Receiver4	4	L O	0 74.0		2 99		10 Snd Lvl	74.0	0.0	The state of the s	80	8
Receiver5	5	0.						70.6			80	-8.0
Receiver6	60		2					70.2			80	80
Receiver7		0						68.9			80	-8.0
Receiver8	ထ	0.0					10 Snd Lvl	70.8			8	-80
Receiver9	ග	1 0.					10 Snd Lvl	72.1			8	φ
Receiver10	10	0.0	The state of the s	1				74.0			œ	-8.0
Receiver11	1	- 0	73.1			73.1	10 Snd Lvl	73.1			8	ထု
Receiver12	12					74.8	Snd	74.8			8	-8.0
Sullivan Apartments	5	18 70.	3 71.8		99		10 Snd Lvl	71.8	0.0	Haterway Amount and the color	8	-8.0
Receiver14	4	8 0.0			2 99	a contraction and the second and the	10 Snd Lvl	73.2			8	φ
Receiver15	15	0.				74.3	10 Snd LvI	74.	3 0.0		8	ထု
Receiver16	16	1 0.0	71.2		7	71.2	10 Snd LvI	71.2	0.0		.00	-8.0
Receiver17	1	j.	0 74.2		99		10 Snd Lvl	74.2	0.0		80	8.0
Receiver18	18	1 0.0			99	69.6	10 Snd Lvl	69.6			8	-8.0
Receiver19	19	1 0.0	0 73.3		66 7:		10 Snd Lvl	73.3	The second secon		8	φ
Receiver20	20	1 0.0					10 Snd Lvl	74.6	0.0		00	-8 -0
Receiver21	21	1 0.0					10 Snd Lvl	71.2	0.0		8	8-0
Receiver22	22	1 0.0			99	•	10 Snd Lvl	70.6	0.0		æ	0.8
Receiver23	23			į	-		10 Snd Lvl	70.07		· · · · · · · · · · · · · · · · · · ·	80	8
Receiver24	24	0.0		j	an Australian and an .			72.3			8	-80
Receiver25	25	1 0.0	71.4	9	66 7	71.4	10 Snd Lvl	71.4	0.0	~	8	ထု

RESULTS: SOUND LEVELS					H.002	2320 Sull	H.002320 Sullivan Road Widening	idening			
Receiver26		0.0	75.2	99	75.2	10	Snd Lvl	75.2	0.0	8	-8,0
Receiver27 27		0.0	75.0	99	75.0	10	Snd Lvl	75.0	0.0	80	-8.0
Receiver28 28	~	0.0	72.6	99	72.6	10	1	72.6	0.0	80	-8.0
Receiver29		0.0	73.1	99	73.1	10	Snd Lvl	73.1	0.0	8	-8.0
Receiver30 30		0.0	74.0	99	74.0	9	ŝ	74.0	0.0	60	φ 0.
Receiver31 31		0.0	73.3	99	73.3	10	1	73.3	0.0	80	-80
Receiver32		0.0	76.2	99	76.2	10		76.2	0.0	00	-8.0
Receiver33	~	0.0	75.5	99	75.5	10		75.5	0.0	00	68.0
Receiver34 34		0.0	72.7	99	72.7	10	1	72.7	0.0	œ	-8.0
Receiver35 35	9		65.2	99	65.2	10	!	65.2	0.0	80	-8
Receiver36 36		0.0	68.5	99	68.5	9	Snd Lvl	68.5	0.0	80	-80
Receiver37 37		0.0	72.0	99	72.0	10	ì	72.0	0.0	∞	-80.0
Receiver38 38	~	0.0	70.5	99	70.5	10	1	70.5	0.0	œ	-80
Receiver39 39		0.0	71.7	99	71.7	10	1	71.7	0.0	00	-8.0
Receiver40 40		0.0	75.2	99	75.2	10	:	75.2	0.0	00	-8.0
Receiver41 41		0.0	9.69	99	9.69	10	į	9.69	0.0	ထ	-8.0
Receiver42	,	0.0	73.3	99	73.3	10	Snd Lvl	73.3	0.0	00	80
Middle School		6.99	70.1	99	3.2	10	Snd Lvl	70.1	0.0	80	0. 8
Dwelling Units	# DOS	Noise Reduction							THE COURT OF THE PARTY OF THE P		
		Min	Avg	Мах							
Office Annual Control of the Control		g g	: : : : : :	dB dB							
All Selected	7		0.0	0.0							•••••
All Impacted	65	0.0	0.0	0.0							
All that meet NR Goal	0	TOTAL STREET,	0.0	0.0							

Future No Build Model Results

_

H.002320 Sullivan Road Widening

***************************************	-	~~~~~~~~~~~~~~~~~~~~~~~~~~~~~~~~~~~~~~									***************************************
LADOTD						18 June 2014	014				
Nina McDaniel						TNM 2.5					
			*****			Calculate	Calculated with TNM 2.5	2.5			
RESULTS: SOUND LEVELS PROJECT/CONTRACT:	H 002330 Sul	O Sullivan	painten Door Windows	2							
RUN:	Sulliva	Sullivan Future No Build	Build	D)							
BARRIER DESIGN:	INPUT	INPUT HEIGHTS	·				Average pa	Average pavement type shall be used unless	shall be used	d unless	
ATMOSONITA.	20,00	10 % U W W 0					a State hig	a State highway agency substantiates the use	substantiate	s the use	
A BOST IENOS,	nan oo	1, 30 % RE					or a differe	or a different type with approval of FHWA	ipproval of FI	HWA.	The state of the s
/er	· · · · · · · · · · · · · · · · · · ·										
Name No.	#DOs	Existing	No Barrier					With Barrier	:		
		LAeq1h	LAeq1h		Increase over existing	r existing	Type	Calculated	Noise Reduction	tion	
			Calculated	Critin	Calculated	Sit.	Impact	LAeq1h	Calculated	Goal	Calculated
						Sub'l Inc					minus Goal
		dBA	dBA	dBA	dB GB	dВ		dBA	ф	g p	B
Receiver2	7	0.0	72.6		66 72	72.6	10 Snd LvI	72.6	0.0		8.0
Receiver3	<u>ر</u>	0.0	1		66 74	74.3	10 Snd LvI	74.3	0.0		88.0
Receiver4	4	0.0	75.9		66 75	75.9	10 Snd Lví	75.9	0.0		8 -8.0
Receiver5	r.	0.0	72.5		66 72	72.5	10 Snd Lvl	72.5	Company of the Spanish		8 -8.0
Receiver6	ω,	0.0	72.0		66 72		0 Snd Lvl	72.0	The American Company		8
Receiver7	7	0.0					10 Snd LvI	7.07			& C. &
Receiver8	ထ	0.0				·	10 Snd LvI	72.7			8 -8.0
	, O	0.0				74.0		74.0	0.0		-8.0
Receiver10	10	0.0	75.9			75.9	10 Snd LvI	75.9	0.0		8 -8.0
Receiver11	1	0.0			The standard and the st	75.0	10 Snd LvI	75.0			-8.0
	12	0.0	76.7			76.7	10 Snd Lvl	76.7	0.0		8 -8.0
Sullivan Apartments	13 18	<u></u>	73.7		99	3.4	10 Snd LvI	73.7			8 -8.0
Receiver14	14		75.1		66 75.1		10 Snd Lvl	75.1	THE PERSONNEL PROPERTY OF THE PERSONNEL PROP	The second secon	9.0
Receiver15	15	0.0				76.2	10 Snd LvI	76.2	0.0		8 -8.0
	16	0.0			66 73.1	The state of the s	10 Snd LvI	73.1			0 8
Receiver17	17	0.0	76.1		66 76.1		10 Snd Lvl	76.1	0.0		-8.0
Receiver18	18	0.0	71.5		66 71.5		IO Snd LvI	71.5	0.0		8-0.8
Receiver19	19	0.0	75.2		66 75	75.2	10 Snd LvI	75.2	0.0		8 -8.0
Receiver20	20	0.0	76.5		92 29	76.5	O Snd LvI	76.5			-8.0
	21	0.0	73,1	The state of the s	66 73.1		10 Snd Lvi	73.1	0.0		8 -8.0
and the second s	22	0.0			66 72		10 Snd LvI	72.5	0.0	5	8.0
1 to 100 miles and the control of th	23	0.0				Ì	10 Snd Lvl	71.9	0.0		8.0
	24	0.0	74.2			2	O Snd LvI	74.2	0.0	A SAMERAN MANAGEMENT OF THE SAMERAN AND THE SA	88.0
Receiver25	25 1	0.0	73.	3 CALLED TO 10 CAL	66 73.		10 Snd Lvi	73.3	0.0		-8.0

priid
20
future
2
23
ĕ
H
tingh
existing\h
320 existing\h
302320 existing\h
H.002320 existing\h
25/H.002320 existing\h
NM25/H.002320 existing/h
:\TNM25\H.002320 existing\h

							CONTRACT COULTER MODE AND	5			
Receiver26	26	0.0	77.1		77.1	10	Snd Lvl	77.1	0.0	80	-8.0
Receiver27	27 1	0.0	76.9		76.9	6	Snd Lvl	76.9	0.0	80	9.0
Receiver28	28 1	0.0	74.5	99	74.5	9	Snd Lvl	74.5	0.0	80	-8.0
Receiver29	29 1	0.0	75.0	**************************************	75.0	10	Snd LvI	75.0	0.0	8	-8.0
Receiver30	30	0.0	75.9		75.9	10	Snd Lvl	75.9	0.0	æ	-8.0
Receiver31	34	0.0	75.		75.2	9	Snd Lvl	75.2	0.0	æ	9.0
Receiver32	32 1	0.0	78.1	1 66	78.1	10	Snd LvI	78.1	0.0	80	-8,0
Receiver33	33	0.0	T. T. T. T. Manuschanders		77.4	10	Snd LvI	77.4	0.0	80	-8.0
Receiver34	34	0.0	The state of the s		74.6	10	Snd LvI	74.6	0.0	80	-8.0
Receiver35	35 1	0.0		1	67.1	10	Snd Lvl	67.1	0.0	ထ	Ö.
Receiver36	36	0.0	www. exe		70.4	10	Snd LvI	70.4	0.0	<u></u>	8-0
Receiver37	37	0.0			73.9	5	Snd Lvl	73.9	0.0	œ	-8.0
Receiver38	38 1	0.0			72.4	5	Snd Lvl	72.4	0.0	8	-8.0
Receiver39	39	0.0	73.	The state of the s	73.6	10	Snd Lvl	73.6	0.0	œ	0.8
Receiver40	40	0.0	77.1	·	77.1	10	Snd LvI	77.1	0.0	œ	0.8
Receiver41	41	0.0	71.		71.5	6	Snd Lvl	71.5	0.0	80	-8.0
Receiver42	42	0.0	75.	99	75.2	10	Snd Lvl	75.2	0.0	80	-8.0
Middle School	43	6.99	72.0	99	5.1	10	Snd Lvl	72.0	0.0	80	-8.0
Dwelling Units	# DOS	Noise Red	Reduction								
		Z L	Avg	Max							
		æ	46	9							
All Selected	71	0.0	0	0.0							
All Impacted		0.0	0.0								
All that mont till One	•	C C									

Future Build Model Results

RESULTS: SOUND LEVELS		***************************************					Ĭ	002320 Su	livan Roa	H.002320 Sullivan Road Widening			
LADOTD Nina McDaniel								18 June 2014 TNM 2 5	014				
RESULTS: SOUND LEVELS PROJECT/CONTRACT:	Ι.	H.002320 Sul	0 Sullivan	livan Road Widening	ning			Calculate	Calculated with TNM 2.5	12.5		_	
BARRIER DESIGN:	<i>n</i> –	NPUT	SUIIIVAN FUTURE BINPUT HEIGHTS	Sullivan Future Build Conditions INPUT HEIGHTS	suo	-41/44/4-4			Average	Average pavement type shall be used unless	shall be us	seq nuless	
ATMOSPHERICS:		68 deg F, 50	F, 50% RH						a State h of a diffe	a State highway agency substantiates the use of a different type with approval of FHWA.	/ substantia approval of	tiates the use of FHWA.	
Receiver Name	, oN	#DUS	Existing	No Barrier	With the second		And the state of t	And the control of th		With Barrier			
))	LAeq1h	LAeq1h		n T	Increase over existing	existing	Type	Calculated	Noise Reduction	luction	
				Calculated	I Critt'n	ğ	Calculated	Crit'n Sub'l Inc	Impact	LAeq1h	Calculated	Goal	Calculated minus
			dBA	dBA	dBA	æ	*	dВ	- American Country have been been as a first of	dBA	ф	gp	dB
Receiver2	2		0.0		70.0	99	70.0	10	Snd Lvl	70,	0	0.0	8.0
Receiver3	e		0.0		71.6	99	71.6		Snd	71.		0.0	
Receiver4	4	-	0.0		73.3	99	73.3	10	Snd Lvl	73.3		0.0	8 -8.0
Receiver5	Ω		0.0		70.2	99	70.2	10	Snd Lv	70.2		0.0	8 -8.0
Receiver6	မ	~	0.0		70.1	99	70.1	10	Snd Lv	70.1		0.0	8-8.0
Receiver7	~	-	0.0		69.3	99	69.3	10	Snd Lv	69.3		0.0	8 -8.0
Receiver8	œ	-	0.0		71.9	99	71.9	10	Snd Lv	71.9	The second secon	0.0	
Receiver9	Ø	-	0.0		72.9	99	72.9	10	Snd Lv	72.9		0.0	
Receiver10	10	~	0.0		75.3	99	75.3	10	Snd Lv	75.3	1	0.0	8 -8.0
Receiver11	#	_	0.0		75.0	99	75.0	10	Snd LvI	75.0	***************************************	0.0	8 -8.0
Receiver12	12	~	0.0		76.5	99	76.5	10	Snd Lv	76.5		0.0	8 -8.0
Sullivan Apartments	13	3	-		3.7	99	3.6	10	Snd Lv	73.7		0.0	-8.0
Receiver14	4	Ø	ö		75.0	99	75.0	10	Ĺ		The state of the s	0.0	8.0
Receiver15	15	-	0.0		76.2	99	76.2	10		76.2	The second secon	0.0	8 -8.0
Receiver16	16	-	ö		73.0	99	73.0	10		73.0		0.0	0.8-
Receiver17	7	4	0.0		76.3	99	76.3	10	SndLv	76.3		0.0	8 -8.0
Receiver18	2	-	0.0		71.2	99	71.2	5	Snd Lv	71.2		0.0	8 -8.0
Receiver19	19	-	0.0		75.2	99	75.2	10	Snd Lv	75.2		0.0	8 -8.0
Receiver20	20	-	0.0		76.6	99	76.6	9	Snd Lvl	76.6		0.0	8-8.0
Receiver21	24	~	0.0		73.0	99	73.0	10	Snd Lvi	73.0		0.0	8 -8.0
Receiver22	22	-	0.0		72.3	99	72.3	5	Snd Lvl	72.3		0.0	8 -8.0
Receiver23	23	-	0.0	(A magamagamaga and a second	71.9	99	71.9	5	Snd LvI	71.9	***************************************	0.0	8
Receiver24	24	-	0.0	**************************************	4,2	99	74.2	10			The same parties and the same same same same same same same sam	0.0	8-8.0
Receiver25	25		0.0		73.3	99	73.3	10	Snd Lvl	73.3		0.0	8 -8.0

C:\TNM25\H.002320 EXISTING\h.002320 future build

Receiver26 26 1 0.0 Receiver27 27 1 0.0 Receiver28 28 1 0.0 Receiver39 30 1 0.0 Receiver30 32 1 0.0 Receiver31 32 1 0.0 Receiver32 32 1 0.0 Receiver33 33 1 0.0 Receiver34 36 1 0.0 Receiver35 38 1 0.0 Receiver40 40 1 0.0 Receiver41 41 1 0.0 Receiver42 42 1 0.0 Middle School 43 4 0.0 Middle School 43 4 0.0 All Selected 43 4 0.0 All Selected 43 4 0.0
27 1 28 1 28 1 30 1 30 1 30 1 30 1 30 1 30 1 30 1 3
28 1 29 1 30 1 30 1 30 1 30 1 30 1 30 1 30 1 3
29 1 30 1 31 1 1 32 1 33 33 34 6 6 36 1 34 6 6 36 1 37 1 38 1 40 1 41 1 41 1 61 43 1 6 61 61 61 61 61 61 61 61 61 61 61 61 61 6
30 1 31 1 32 1 32 1 33 1 34 6 6 36 1 36 1 40 1 41 1 41 1 61 42 1 61 68 6 61 60 60 1 61
33 1 1 3 1 1 3 3 1 1 3 3 1 1 3 3 1 1 3 1
33 1 33 1 34 6 6 34 6 34 6 34 6 9 1 9 1 9 1 9 1 9 1 9 1 9 1 9 1 9 1 9
33 1 34 6 35 1 36 1 37 1 40 1 41 1 41 1 41 1 61 4 61 4 61 4 61 1 61 4 61 1 61 4 61 1 61 1
34 6 36 1 36 1 37 1 40 1 40 1 41 1 60 4 60 4 60 4 60 6 60 6 60 6 60 6 60 7 71
36 1 36 1 36 1 36 1 37 1 40 1 40 1 40 1 40 1 40 1 60 60 60 60 60 60 60 60 60 60 60 60 60
36 1
338 1 38 1 40 1 40 1 40 1 40 1 40 1 40 1 40 1 60 1 6
38 1 39 1 40 1 41 1 42 1 6 43 1 6 Min Min dB
40 1 41 42 1 6 6 6 6 6 6 6 6 6
40 1 40 1 0 1 1 1 1 1 1 1 1 1 1 1 1 1 1
oi 43 1 6 1 1 1 1 1 1 1 1 1 1 1 1 1 1 1 1 1
ol 43 1 6 1 1 6 1 1 1 1 1 1 1 1 1 1 1 1 1 1
ol 43 1 6 ilts # DUs Noise Min Min dB
DUS Noise Min Min dB Min dB AB
Min dB // 71 0.0
dB 71 0.0
71 0.0
All that meet NR Goal 0.0

Max dB

0.0

0 0 0

H.002320 Sullivan Road Widening

RESULTS: SOUND LEVELS

Snd Lvl Snd Lvl

Snd Lv Snd Lvl Snd Lvl Snd Lv Snd Lvl Snd Lvl Snd Lvl Snd Lv

0.8

00 00 00 00 00 00 00 00

0 0 0 0 0 0 0 0 0 0 0 0 0 0 0 0 0

Snd Lv Snd Lvl Snd Lvl Snd Lvl Snd Lvl Snd Lvl

ထု ထု

Feasibility and Reasonableness Worksheets

Feasibility Worksheet

Project	ID number H.002320.2	Route Location Sullivan Road			
Barrier	Location N/A	Length (feet) 0	Height (feet) 0		
Number of first row receptors adjacent to barrier): N/A	Number of first in that achieve at lead reduction in nois N/A	east a 5dBA	% that achieve ≥ 5 dBA reduction: N/A		
Are there any additional feasibility issues to consider?	Explain: Due to frequent breaks required for driveway access, a barrier would not achieve any significant noise reduction.				
Based on the above, is the barrier feasible?	Circle Yes or No Explain: Due to the ineffectiveness of a noise wall at this site, it is determined that a barrier design is not feasible.				

Reasonableness Worksheet **DURING DESIGN**

If optional factors apply, what is the added amount? N/A Is Cost per Benefited Receptor less than \$35,000 + Added Amount? N/A Criterion 2: Design Goal Circle: Yes or No (If no, explain below) At least an 8dBA reduction at 1 receptor? Criterion 3: Desires of Benefited Receptors Circle: Yes or No (If no, explain below & skip to bottom question) Notes: Receptors were not questioned. Circle: Yes or No (If no, explain below & skip to bottom question) Notes: Receptors were not questioned. Circle: Yes or No (If no, explain below & skip to bottom question) Notes: Receptors were not questioned. Circle: Yes or No (If no, explain below & skip to bottom question) Notes: Receptors were not questioned. Circle: Yes or No (If no, explain below & skip to bottom question) Notes: Receptors were not questioned. Circle: Yes or No (If no, explain below & skip to bottom question) Notes: Receptors were not questioned. Circle: Yes or No (If no, explain below & skip to bottom question) Notes: Receptors were not questioned. Circle: Yes or No (If no, explain below) Notes: Receptors were not questioned. Circle: Yes or No (If no, explain below) Notes: Receptors were not questioned. Circle: Yes or No (If no, explain below) Notes: Receptors were not questioned. Circle: Yes or No (If no, explain below) Notes: Receptors were not questioned. Circle: Yes or No (If no, explain below) Notes: Receptors were not questioned. Circle: Yes or No (If no, explain below) Notes: Receptors were not questioned. Circle: Yes or No (If no, explain below) Notes: Receptors were not questioned. Circle: Yes or No (If no, explain below) Notes: Receptors were not questioned. Circle: Yes or No (If no, explain below) Notes: Receptors were not questioned. Notes: Receptors were not questioned.	Veasouanieuess	Reasonableness worksneet <u>DUKING DESIGN</u>						
Length Height Location		ID number	Ro	ute	Parish/City			
Barrier N/A N/A N/A N/A Criterion 1: Cost Total Square Feet of Barrier Cost/Sq. ft. Total Cost Benefited Receptors Receptor N/A N/A N/A N/A N/A If optional factors apply, what is the added amount? N/A If optional factors apply, what is the added amount? N/A Is Cost per Benefited Receptor less than \$35,000 + Added Amount? N/A Criterion 2: Design Goal Circle: Yes or No (If no, explain below) Notes: Due to the frequent breaks required for driveway access, a barrier would not achieve any significant noise reduction Criterion 3: Desires of Benefited Receptors Circle: Yes or No (If no, explain below & skip to bottom question) Notes: Receptors were not questioned. Circle: Yes or No (If no, explain below & skip to bottom question) Notes: Receptors were not questioned. Circle: Yes or No (If no, explain below & skip to bottom question) Notes: Receptors were not questioned. Circle: Yes or No (If no, explain below & skip to bottom question) Notes: Receptors were not questioned. Circle: Yes or No (If no, explain below & skip to bottom question) Notes: Receptors were not questioned. Circle: Yes or No (If no, explain below & skip to bottom question) Notes: Receptors were not questioned. Circle: Yes or No (If no, explain below & skip to bottom question) Circle: Yes or No (If no, explain below & skip to bottom question) Circle: Yes or No (If no, explain below & skip to bottom question) Circle: Yes or No (If no, explain below & skip to bottom question) Circle: Yes or No (If no, explain below & skip to bottom question) Circle: Yes or No (If no, explain below & skip to bottom question) Circle: Yes or No (If no, explain below & skip to bottom question) Circle: Yes or No (If no, explain below & skip to bottom question) Circle: Yes or No (If no, explain below & skip to bottom question) Circle: Yes or No (If no, explain below & skip to bottom question)	Project	H.002320.2	Sulliv	van Rd	East Baton Rouge Parish/ Baton Roug		arish/Baton Rouge	
Total Square Feet of Barrier Cost/Sq. ft. Total Cost Number of Benefited Receptors N/A N/A N/A N/A N/A N/A N/A N/		Length	Не	ight	Locatio	1		
Total Square Feet of Barrier Cost/Sq. ft. Total Cost Benefited Receptors Receptor N/A N/A N/A N/A N/A If optional factors apply, what is the added amount? N/A Is Cost per Benefited Receptor less than \$35,000 + Added Amount? Circle: Yes or No(If no, explain below) Notes: Due to the frequent breaks required for driveway access, a barrier would not achieve any significant noise reduction Circle: Yes or No(If no, explain below & skip to bottom question) Notes: Receptors Circle: Yes or No(If no, explain below & skip to bottom question) Notes: Receptors were not questioned. Circle: Yes or No(If no, explain below & skip to bottom question) Notes: Receptors were not questioned. Circle: Yes or No(If no, explain below & skip to bottom question) Notes: Receptors were not questioned. Circle: Yes or No(If no, explain below & skip to bottom question) Notes: Receptors were not questioned. Criterion 1 Criterion 2 Criterion 3 Date (yes or no) (yes or no) No No 6/17/14	Barrier	N/A	N/A		N/A			
Benefited Receptors Receptor Recept	Criterion 1: Cost					,		
Receptors Receptor N/A N/A N/A N/A N/A N/A N/A N/A If optional factors apply, what is the added amount? N/A Is Cost per Benefited Receptor less than \$35,000 + Added Amount? N/A Criterion 2: Design Goal Circle: Yes or No (If no, explain below) Notes: Due to the frequent breaks required for driveway access, a barrier would not achieve any significant noise reduction. Criterion 3: Desires of Benefited Receptors Circle: Yes or No (If no, explain below & skip to bottom question) Notes: Receptors were not questioned. Circle: Yes or No (If no, explain below & skip to bottom question) Notes: Receptors were not questioned. Criterion? Criterion 1 Criterion 2 Criterion 3 Date (yes or no) (yes or no) No No No 6/17/14	Total Square	Cost/Sq. ft.	Tota	al Cost	Numbe	rof	Cost per	
N/A N/A N/A N/A N/A N/A N/A N/A	Feet of Barrier				Benefite	ed	Benefited	
If optional factors apply, what is the added amount? N/A Is Cost per Benefited Receptor less than \$35,000 + Added Amount? N/A Criterion 2: Design Goal Circle: Yes or No (If no, explain below) At least an 8dBA reduction at 1 receptor? Criterion 3: Desires of Benefited Receptors Circle: Yes or No (If no, explain below & skip to bottom question) Notes: Receptors were not questioned. Circle: Yes or No (If no, explain below & skip to bottom question) Notes: Receptors were not questioned. Circle: Yes or No (If no, explain below & skip to bottom question) Notes: Receptors were not questioned. Circle: Yes or No (If no, explain below & skip to bottom question) Notes: Receptors were not questioned. Circle: Yes or No (If no, explain below & skip to bottom question) Notes: Receptors were not questioned. Circle: Yes or No (If no, explain below & skip to bottom question) Notes: Receptors were not questioned. Circle: Yes or No (If no, explain below & skip to bottom question) Notes: Receptors were not questioned. Circle: Yes or No (If no, explain below) Notes: Receptors were not questioned. Circle: Yes or No (If no, explain below) Notes: Receptors were not questioned. Circle: Yes or No (If no, explain below) Notes: Receptors were not questioned. Circle: Yes or No (If no, explain below) Notes: Receptors were not questioned. Circle: Yes or No (If no, explain below) Notes: Receptors were not questioned. Circle: Yes or No (If no, explain below) Notes: Receptors were not questioned. Circle: Yes or No (If no, explain below) Notes: Receptors were not questioned. Circle: Yes or No (If no, explain below) Notes: Receptors were not questioned. Circle: Yes or No (If no, explain below) Notes: Receptors were not questioned. Notes: Receptors were not questioned.					Recepto	ors	Receptor	
Is Cost per Benefited Receptor less than \$35,000 + Added Amount? N/A Criterion 2: Design Goal Circle: Yes or No (If no, explain below) At least an 8dBA reduction at 1 receptor? Criterion 3: Desires of Benefited Receptors Circle: Yes or No (If no, explain below and significant noise reduction Criterion 3: Desires of Benefited Receptors Circle: Yes or No (If no, explain below and skip to bottom question) Notes: Receptors were not questioned. Circle: Yes or No (If no, explain below and skip to bottom question) Notes: Receptors were not questioned. Circle: Yes or No (If no, explain below and skip to bottom question) Notes: Receptors were not questioned. Circle: Yes or No (If no, explain below and skip to bottom question) Notes: Receptors were not questioned. Circle: Yes or No (If no, explain below and skip to bottom question) Notes: Receptors were not questioned. Circle: Yes or No (If no, explain below and skip to bottom question) Notes: Receptors were not questioned. Circle: Yes or No (If no, explain below and skip to bottom question) Notes: Receptors were not questioned. Circle: Yes or No (If no, explain below and skip to bottom question) Notes: Receptors were not questioned. Circle: Yes or No (If no, explain below and skip to bottom question) Notes: Receptors were not questioned. Circle: Yes or No (If no, explain below and skip to bottom question) Notes: Receptors were not questioned. Circle: Yes or No (If no, explain below and skip to bottom question) Notes: Receptors were not questioned. Circle: Yes or No (If no, explain below and skip to bottom question) Notes: Receptors were not questioned. Circle: Yes or No (If no, explain below and skip to bottom question) Notes: Receptors were not questioned. Circle: Yes or No (If no, explain below and skip to bottom question) Notes: Receptors were not questioned. Circle: Yes or No (If no, explain below and skip to bottom question) Notes: Receptors were not questioned. Circle: Yes or No (If no, explain below and skip to bottom ques	N/A	N/A I	N/A		N/A		N/A	
Criterion 2: Design Goal Circle: Yes or No (If no, explain below) At least an 8dBA reduction at 1 receptor? Criterion 3: Desires of Benefited Receptors Circle: Yes or No (If no, explain below & skip to bottom question) Notes: Receptors were not questioned. Circle: Yes or No (If no, explain below & skip to bottom question) Notes: Receptors were not questioned. Total number of yof responses Is yor ≥ 50? Query Results: Criterion 1 Criterion 2 Criterion 3 Date (yes or no) No No No 6/17/14	If optional factor.	s apply, what is	the	added am	ount? I	N/A		
At least an 8dBA reduction at 1 receptor? Circle: Yes or No (If no, explain below) Notes: Due to the frequent breaks required for driveway access, a barrier would not achieve any significant noise reduction Criterion 3: Desires of Benefited Receptors Circle: Yes or No (If no, explain below & skip to bottom question) Notes: Receptors were not questioned. Circle: Yes or No (If no, explain below & skip to bottom question) Notes: Receptors were not questioned. Total number of % of responses Is % for ≥ 50? Query Results: Criterion 1 Criterion 2 Criterion 3 Date (yes or no) (yes or no) No No No 6/17/14	ls Cost per Benefi	ited Receptor le	ss th	an \$35,00	00 + Adde	ed Amo	unt? N/A	
At least an 8dBA reduction at 1 receptor? Criterion 3: Desires of Benefited Receptors Circle: Yes or No (If no, explain below & skip to bottom question) Notes: Receptors were not questioned. Cueried benefited receptors? Total number of responses for a barrier Results: Criterion 1 Criterion 2 Criterion 3 Date (yes or no) Reasonableness No No No 6/17/14	Criterion 2: Desig	ın Goal	***************					
At least an 8dBA reduction at 1 receptor? Criterion 3: Desires of Benefited Receptors Circle: Yes or No (If no, explain below & skip to bottom question) Notes: Receptors were not questioned. Cueried benefited receptors? Total number of responses for a barrier Results: Criterion 1 Criterion 2 Criterion 3 Date (yes or no) Reasonableness No No No 6/17/14								
Criterion 3: Desires of Benefited Receptors Circle: Yes or No (If no, explain below & skip to bottom question) Queried benefited receptors? Total number of responses for a barrier Results: Criterion 1 Criterion 2 Criterion 3 Date (yes or no) Reasonableness No No No No 6/17/14	At least an							
Criterion 3: Desires of Benefited Receptors Circle: Yes or No (If no, explain below & skip to bottom question) Queried Notes: Receptors were not questioned. Total number of responses % of responses Is % for ≥ 50? Query responses for a barrier Results: Criterion 1 Criterion 2 Criterion 3 Date (yes or no) Reasonableness	8dBA reduction	barrier would not achieve any significant noise reduction						
Queried Notes: Receptors were not questioned. Notes: Receptors were not questioned.	at 1 receptor?							
Queried benefited receptors? Total number of % of responses Is % $for \ge 50$? Query Results: Criterion 1 Criterion 2 Criterion 3 Date (yes or no) Reasonableness No No No No 6/17/14	Criterion 3: Desire	es of Benefited i	Rece	ptors		(12000 (1700 (180) (1800 (1800 (1800 (1800 (1800 (1800 (1800 (1800 (180)		
Queried benefited receptors? Total number of % of responses Is % $for \ge 50$? Query Results: Criterion 1 Criterion 2 Criterion 3 Date (yes or no) Reasonableness No No No No 6/17/14		Circle: Yes or No (If no, explain below & skip to bottom question)						
receptors? Total number of responses S % for \geq 50? Query For a barrier Criterion 2 Criterion 3 Cyes or no) Cyes or no) Cyes or no Reasonableness No No No No 6/17/14 Criterion 3 Contact Con	Queried							
Query Results:Total number of responses% of responses for a barrierIs % for ≥ 50?Criterion 1 (yes or no)Criterion 2 (yes or no)Criterion 3 (yes or no)Date (yes or no)ReasonablenessNoNo6/17/14	benefited							
Query Results:responses for a barrierCriterion 1 (yes or no)Criterion 2 (yes or no)Criterion 3 (yes or no)Date (yes or no)ReasonablenessNoNoNo6/17/14	receptors?							
Results: Criterion 1 Criterion 2 Criterion 3 Date (yes or no) (yes or no) Reasonableness No No No 6/17/14		Total number of $\%$ of responses Is $\%$ for ≥ 50 ?						
Criterion 1 Criterion 2 Criterion 3 Date (yes or no) (yes or no) Reasonableness No No No 6/17/14	Query							
Reasonableness (yes or no) (yes or no) (yes or no) No No 6/17/14	Results:							
Reasonableness No No No 6/17/14		Criterion 1	Cri	terion 2	Criter	ion 3	Date	
Redsolidateliess		(yes or no)	(ye	s or no)	(yes c	or no)		
criteria met?	Reasonableness	No	No		No		6/17/14	
	criteria met?							

Wetlands Analysis

WETLAND FINDING - RE-EVALUATION

STATE PROJECT NO. H.002320 FEDERAL AID NO. H002320 SULLIVAN ROAD WIDENING (WAX - HOOPER) EAST BATON ROUGE PARISH

The original Wetland Finding was completed by biologists with Providence Engineering and Environmental Group LLC on December 5, 2008. Because the finding is greater than 5 years old, a re-evaluation was warranted. After reviewing aerial photographs, the *Soil Survey of East Baton Rouge Parish* produced by the U.S. Department of Agriculture, and U.S. Geological Survey maps, staff biologists of the Louisiana Department of Transportation & Development (LDOTD) Environmental Section conducted a field survey on April 2, 2013. The project area was traversed to insure adequate coverage. No wetlands were found in a thorough examination of the proposed project site.

No changes were found to the project area as described in the original wetland assessment; however, since the time of the original report, the project limits have been changed. The proposed project limits now encompass only Drainage Features 4 and 5, which are described in the attached original report.

It is the professional opinion of LDOTD biologists that no portion of the project site satisfies the criteria to be jurisdictional wetlands pursuant to the *Army Corps of Engineers' 1987 Manual* (or 2010 *Regional Supplement*) with subsequent clarification memoranda and pursuant to confirmation by the Army Corps of Engineers. It is our conclusion that the proposed project will impact a total of **approximately 0.40 acres of jurisdictional Other Waters of the U.S.** at Drainage Features 4 and 5.

/Cyndi Bowman

Environmental Impact Specialist

November 1, 2013



1201 Main Street Baton Rouge, LA 70802 (225) 766-7400 P. O. Box 31 Sulphur, LA 70664 (337) 528-0066 1317 24th Avenue, Suite C Gulfport, MS 39501 (228) 868-9591

1200 Walnut Hill Lane, #1000 Irving, TX 75038 (972) 550-9326

January 29, 2009

Mr. Robert Heffner Chief, Surveillance and Enforcement Section New Orleans District U.S. Army Corps of Engineers 7400 Leake Avenue New Orleans, Louisiana 70118-3651

Ref: Wetland Delineation/Request for Jurisdictional Determination

Hooper Road and Sullivan Road Intersection Improvements

Department of Public Works - Green Light Plan

East Baton Rouge Parish, Louisiana Providence Project No. 079-007

Dear Mr. Heffner:

On behalf of the East Baton Rouge Parish Department of Public Works, Providence Engineering and Environmental Group LLC (Providence) is submitting this wetland delineation data report and request for jurisdictional determination for roadway improvements at the intersection of Hooper Road and Sullivan Road (referred to as Site) in East Baton Rouge Parish, Louisiana.

PROJECT LOCATION & DESCRIPTION

The Site is approximately 7.74 miles east/northeast of the I-110, Baton Rouge Metro Airport exit (Exit 6) in Central, Louisiana and is centered at Lat. 30°33'15.35"N; Long. 91°02'12.76"W in Sections 5, 6, 68, and 69, T6S-R2E. Approximately 10,200 linear-feet of existing and required, 100 feet right-of-way (ROW) are proposed for intersection and roadway improvements. The proposed Site consists primarily of residential housing and commercial developments with mowed and maintained grass dominated by St. Augustine and early successional invader species. A total of five (5) unnamed drainage features are proposed to be crossed by the project. Access to the location is via existing public roads.

BACKGROUND

On December 5, 2008, Providence visited the Site and collected field data using methods and procedures found in the Corps of Engineers Wetland Delineation Manual (*U.S. Army Engineer Waterways Experiment Station* 1987) to determine the presence or absence of potential jurisdictional wetlands and/or "other" waters of the U.S. on the Site. Mapped information sources used by Providence include the *Soil Survey of East Baton Rouge Parish* (USDA Soil Conservation Service 1968), U.S.G.S. 7.5-minute topographic maps, the NRCS Web Soil Survey, and infrared aerial photography. Included as attachments are a Vicinity Map (Figure 1), Site Location Map (Figure 2), Site Plan (Figures 3a and 3b), Aerial Photograph (Figure 4), Soils Map (Figure 5), and Light Detection and Ranging (LIDAR) Map (Figure 6). Also attached

Mr. Robert Heffner January 29 2009 Page 2 of 3

for your review are Routine Wetland Determination Data Forms (Appendix A) and copies of the Site's photographs (Appendix B). Photographs are centered on soil profiles and depict typical habitat and landscape features in each cardinal direction.

SOILS

The NRCS's Web Soil Survey was used to map soil series. The revised official series descriptions were used to describe profiles, phase, subgroup, and drainage class of soils underlying the Site. The Web Soil Survey shows that the Site may be underlain by four (4) different soil series ((Deerford-Verdun complex, 0 to 2 percent slopes (DaA), Dexter very fine sandy loam, 1 to 3 percent slopes (DrB), Gilbert silt loam, 0 to 1 percent slopes (GeA), and Urban land (UrA)) (Figure 5).

Providence collected soil samples between the surface and approximately 16 inches. The depth of each sample was sufficient to determine changes in upper horizons and to observe field indicators of hydric soil. Field data indicate that the Site is underlain primarily by Urban land and Deerford silt loam, 0 to 2 percent slopes (**Appendix A**). Of the above-referenced soils, Gilbert silt loam, 0 to 1 percent slopes, is the only series listed as a hydric soil on both the local list (NRCS Web Soil Survey 2008) and national list (NRCS 2008 Hydric Soils List by State). The wetland criterion for hydric soils was met at two (2) of the eight (8) sample locations established by Providence to characterize the Site (**Appendix A**).

VEGETATION

Dominant vegetation at the Site is mowed and maintained grass. The Site is dominated by St. Augustine grass (*Stenotaphrum secundatum*), yaupon (*Ilex vomitoria*), Chinese privet (*Ligustrum sinense*), and Louisiana blackberry (*Rubus louisianus*). Tree species observed within the existing and required ROW consist primarily of loblolly pine (*Pinus taeda*), Chinese tallow tree (*Sapium sebiferum*), American elm (*Ulmus americana*), sweet pecan (*Carya illinoensis*), and live oak (*Quercus virginiana*). The criterion for hydrophytic vegetation was met at all eight (8) sample locations established by Providence to characterize the Site (**Appendix A**).

HYDROLOGY

The Site is relatively level with an elevation at approximately 60-65 feet above National Geodetic Vertical Datum (NGVD) (Figure 6). Drainage appears to be by sheet flow in conformance with slight changes in elevation throughout the Site. Drainage from sheet flow is intercepted by five (5) unnamed drainage features (referred to as Drainage Features 1-5). All drainage features identified on the Site are vegetated and range from approximately 5 feet to 50 feet in width (Figures 3a - 3b and Table 1). Roadside ditches (approximately 5 feet in width and 3 feet in depth) parallel Hooper Road to the north and south and Sullivan Road to the east and west and act as confluences for sheet flow to Drainage Features 1-5. None of the above-referenced drainage features at the Site are characterized by herbaceous wetland fringes but may potentially be considered "other" waters of the U.S. subject to the Corps jurisdiction due to a potential surface connection to Beaver Bayou and the Comite River. The wetland criterion for hydrology was absent within areas restricted to the proposed ROW (Appendix A).

CONCLUSIONS

The Site is comprised mainly of mowed and maintained grass. Vegetative communities at the Site are characterized by hydrophytic vegetation; however, no wetland hydrologic indicators

Mr. Robert Heffner January 29 2009 Page 3 of 3

were observed during the site visit. Although hydric soils are present, the majority of the Site is characterized by upland habitat. Sample locations, potential "other" waters of the U.S., and LIDAR contours are shown on the attached figures (Figures 1-6).

Table 1: Approximate size and length of potential "other" waters of the U.S.

Special Aquatic Sites	Approximate Crossing Length (feet)	Approximate Width (feet)	Approximate Size (acres)
Potential "other" waters of the U.S.			
 Drainage Feature 1 	100	5 .	0.01
- Drainage Feature 2	45	50	0.05
- Drainage Feature 3	100	30	0.07
- Drainage Feature 4	400	40	0.37
- Drainage Feature 5	45	32	0.03

If you have any questions about this request, or require additional information, please contact Hunter Guidry at (225) 755-0044.

Sincerely,

Providence Engineering and Environmental Group LLC

Monica Herrera

Project Environmental Specialist

Encl: As stated

cc: Sparky Hoffman, GLP Director of Engineering

FIGURE 1

VICINITY MAP

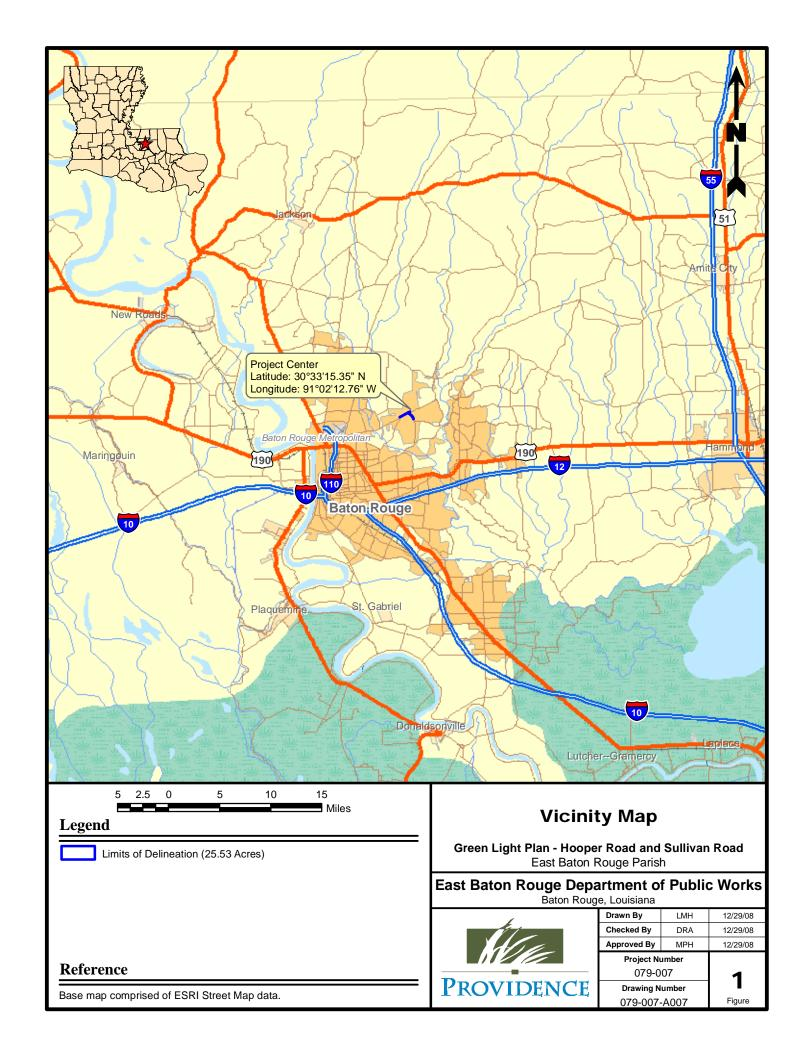


FIGURE 2 SITE LOCATION MAP

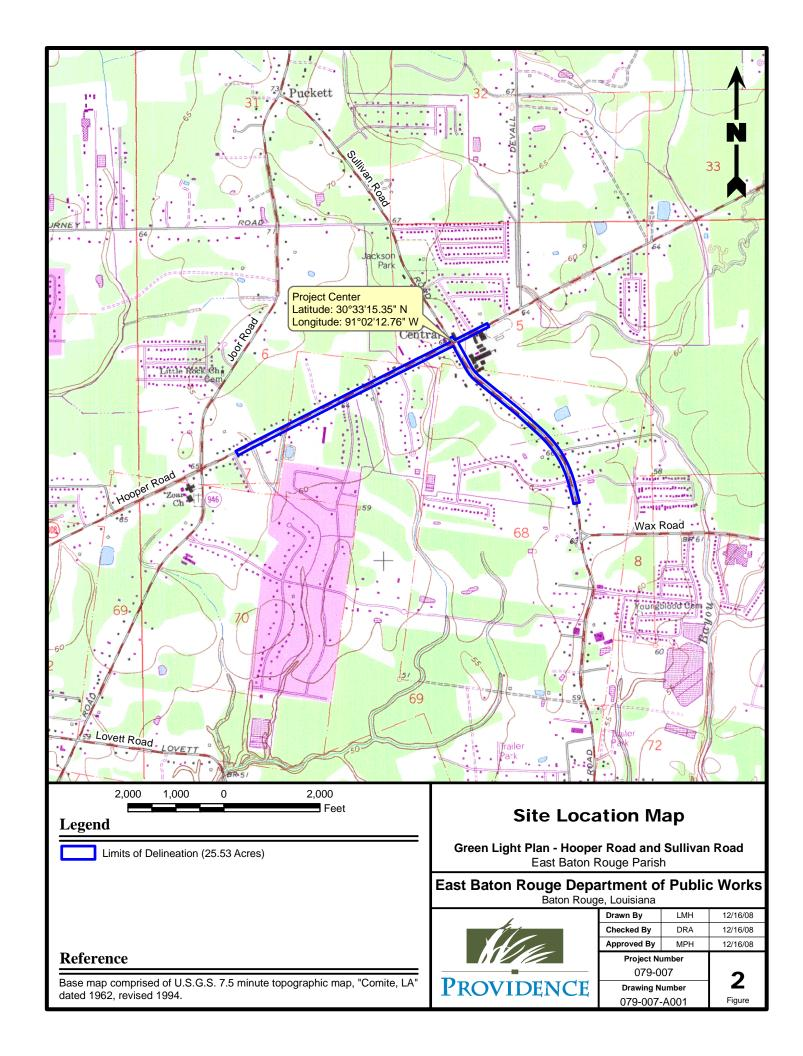


FIGURE 3a

SITE PLAN

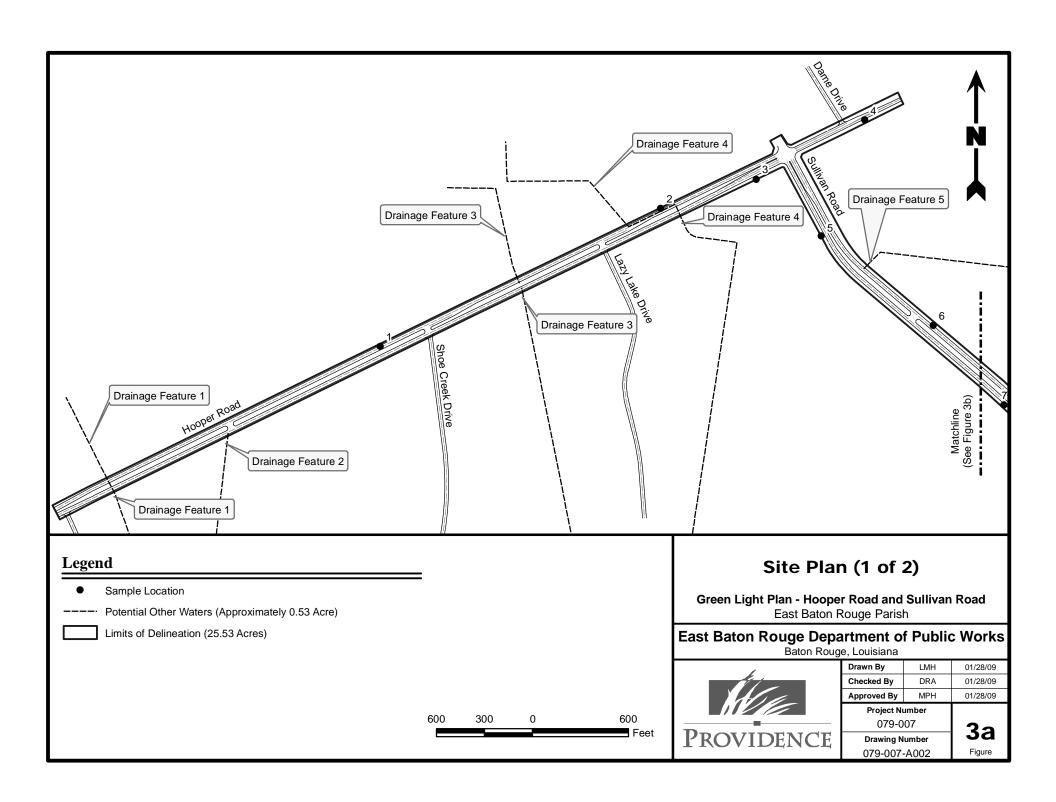


FIGURE 3b

SITE PLAN

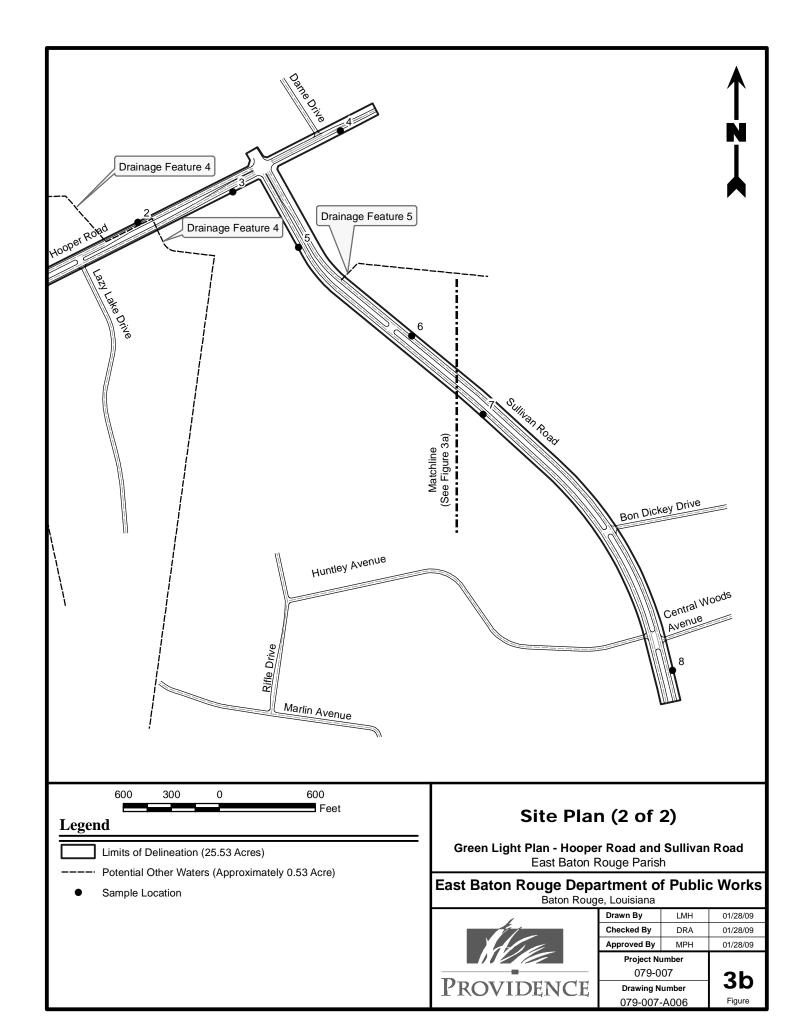
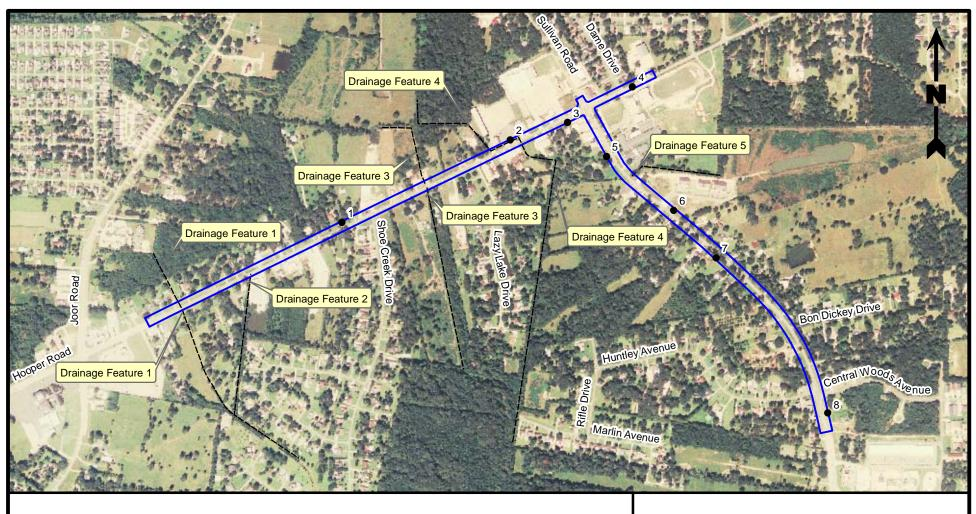


FIGURE 4 AERIAL PHOTOGRAPH



Legend

Limits of Delineation (25.53 Acres)

---- Potential Other Waters (Approximately 0.53 Acre)

Sample Location

Reference

Base map comprised of 2007 aerial photograph.



Aerial Photograph

Green Light Plan - Hooper Road and Sullivan Road
East Baton Rouge Parish

East Baton Rouge Department of Public Works

Baton Rouge, Louisiana



Project No	_			
Approved By	MPH	01/28/09		
Checked By				
Drawn By	LMH	01/28/09		

 Drawing Number
 4

 079-007-A003
 Figure

FIGURE 5

SOILS MAP

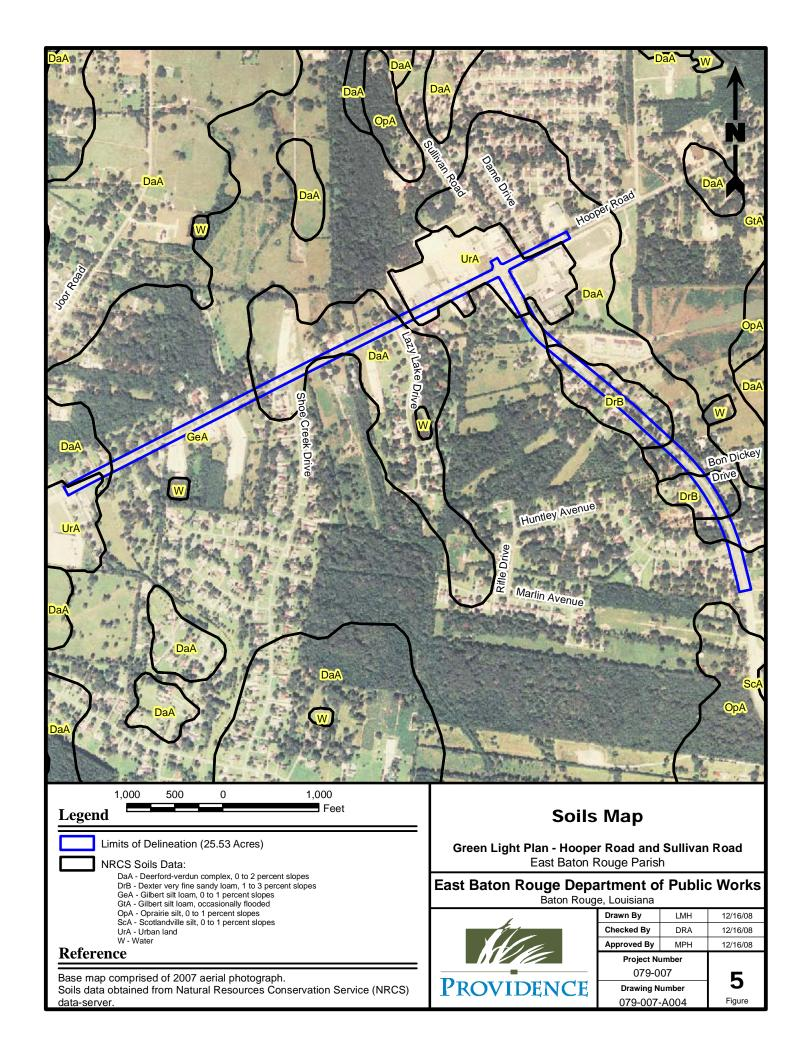
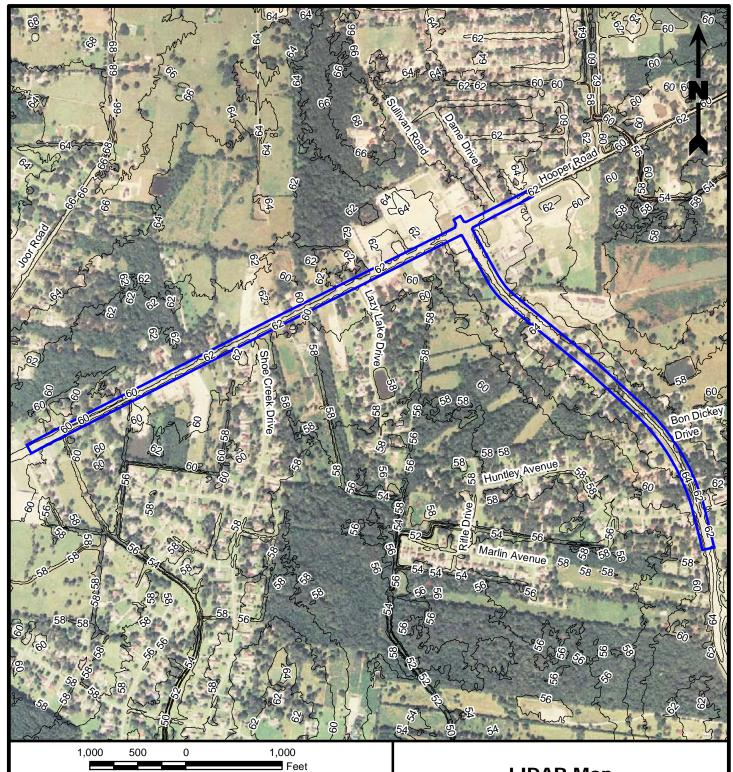


FIGURE 6

LIDAR MAP



Legend



Limits of Delineation (25.53 Acres)

LIDAR Contours

Reference

Base map comprised of 2007 aerial photograph. LIDAR Contours comprised of USACE/FEMA, elevation contours, dated 2003.

LIDAR Map

Green Light Plan - Hooper Road and Sullivan Road
East Baton Rouge Parish

East Baton Rouge Department of Public Works Baton Rouge, Louisiana



Drawn By	LMH	12/16/08
Checked By	DRA	12/16/08
Approved By	MPH	12/16/08
Project No		
079-0	07	6
Drawing N	0	
079-007	Figure	

APPENDIX A ROUTINE WETLAND DETERMINATION DATA FORMS

DATA FORM: ROUTINE WETLAND DETERMINATION (1987 COF Wetlands Delineation Manual)

		· · · · · · · · · · · · · · · · · · ·		Wetlands	Delineation Manu				
		Hooper Road and Sull				Date:		12/5/2008	
Applic	ant/Owner:	East Baton Rouge De	partment o	f Public Wo				Baton Ro	ouge
Inve	estigator(s):	Monica Herrera and B	lake Perkir	าร	State: Louisiana				
	Do Normal	Circumstances exist o	n the site?		Yes	Commi	unity ID:	Mowed/N	/laintained
Is the sit	te significan	itly disturbed (Atypical S	Situation)?		No		_		
		e area a potential Prob			No		Plot ID:		1
		(If needed, explain or					_		
VEGETAT	TION		•						
	Dominant P	lant Species	Stratum	Indicator	Dominant P	lant Species		Stratum	Indicator
Sapium se			T	FAC				Otrata	a.cato.
Carya illin			Ť	FAC+					
Ilex vomite			S	FAC					
Rubus Iou			S	FAC					
	rum secund	datum		FAC					
<u> </u>									
Percent of	f Dominant	Species that are OBL,	FACW or F	AC (exclud	ling FAC-)·		100%		ı
	narks:	openies that are obl.,	171011 011	710 (CXCIGC	ang i AO j.		10070		
rton	iarno.								
-									
HYDROLO	ocv								
		Data (Danariha in Dara			I Wat	lond Lludrolon	u Indiaate		
X	_ Recorded	Data (Describe in Rem				tland Hydrolog	y indicate	ors:	
		Stream, Lake, or Tide	Gauge		Primary Inc				
	X	Aerial Photographs				Inundated	l 40	Lankan	
	X	Other				Saturated in U	Jpper 12	inches	
	_ No Record	ded Data Available				Water Marks			
E: 1101					No No	Drift Lines			
Field Obse		107 d	(in.)		No No	Sediment Dep			
			No Drainage pattern In Wetlands Secondary Indicators (2 or more required):						
		/ater in Pit: None							
D	Depth to Saturated Soil: None (in.)					Oxidized Roo			
						Water-Staine			
						Local Soil Su	•		
					No	FAC-Neutral			
<u> </u>						Other (Explain	n in Rema	arks)	
	narks:								
Other: US	GS 7.5-min	ute Topographic Map.							
SOILS									
Soil Se	ries/Phase:	Gilbert silt loam, 0-1 p	ercent slop	oes	Drainage Class:	poorly drained	d		
	Subgroup:	Typic Glossaqualfs			Do Field Obse	ervations Conf	firm Mapp	ed Type?	Yes
				Soil Profile	Description:				
Depth		Matrix Color		Colors	Mottle Abundance/				
(Inches)	Horizon	(Munsell Moist)	(Munse	ell Moist)	Size/Contrast	Texture, 0	Concretion	ns, Structu	ure, etc.
0-10	Ар	10YR 5/3		,		,	silt lo		
11-16+	Eg	10YR 6/2					silt lo	am	
_	,								
				Hydric Soil	Indicators:				
No	Histosol			No	Concretions				
No	Histic Epip	nedon		No	High Organic Content	in Surface lav	er in San	dy Soils	
No	Sulfidic Oc			No	Organic Streaking in S		rei III Saii	uy Julis	
Yes	_	sture Regime		Yes	Listed on Local Hydric				
No		Conditions		Yes	Listed on National Hyd				
No		Low-Chroma Colors		165					
				1 +6 *0 ab 0	Other (Explain in Rem	iaiks)			
Reli	narks:	Unconsolidated fill was	s observed	trirougnou	г Ар попион.				
-									
					TERMINATION				
		c Vegetation Present?	Yes	Rem	arks:				
		nd Hydrology Present?	No						
		Hydric Soils Present?	Yes						
Is this San	npling Point	Within a Wetland?	No						
		•							

DATA FORM: ROUTINE WETLAND DETERMINATION (1987 COF Wetlands Delineation Manual)

				Wetlands	Delineation Manu					
		Hooper Road and Sull				Date:		12/5/2008		
		East Baton Rouge De			orks	Parish: East Baton Roug				
Inve		Monica Herrera and B			.,	State:		Louisiana		
		Circumstances exist o			Yes	Commu	inity ID: _	Mowed/N	/laintained	
Is the sit		ntly disturbed (Atypical			No PluiP					
	Is th	e area a potential Prob			No		Plot ID:		2	
VEGETAT	TION	(If needed, explain or	n reverse.)							
VEGETAT		V . O . '	0				1	. .		
		Plant Species	Stratum	Indicator	Dominant P	lant Species		Stratum	Indicator	
	rum secuno	gatum	<u>H</u>	FAC						
	halepense	<u> </u>	H H	FACU+						
Polygoriul	m punctatur	II .	П	FACW+			-			
Percent of	f Dominant	Species that are OBL,	FACW or F	AC (exclud	ding FAC-):		67%			
	narks:	Polygonum punctatum								
HYDROLO	OGY									
X		Data (Describe in Rem	arks):		We	tland Hydrolog	v Indicat	ors:		
	_110001404	Stream, Lake, or Tide			Primary Inc		,			
	X	Aerial Photographs		No	Inundated					
	X	Other		No	Saturated in U	Jpper 12	Inches			
	No Record	ded Data Available		No	Water Marks					
	_		No	Drift Lines						
Field Obse	ervations:				No	Sediment Dep	osits			
De	epth of Surf	ace Water: None	No Drainage pattern In Wetlands							
		Vater in Pit: None	Secondary	Indicators (2 of						
D	Depth to Saturated Soil: None (in.)				No	Oxidized Root				
					No	Water-Stained				
					No	Local Soil Sur	•	ì		
					No	FAC-Neutral				
						Other (Explain	n in Rem	arks)		
	narks:									
Other: US	GS 7.5-min	ute Topographic Map.								
2011.0										
SOILS										
Soil Se		Urban land			Drainage Class: N/A Do Field Observations Confirm Mapped Type? N/A					
	Subgroup:	N/A				ervations Conf	irm Mapp	ped Type?	N/A	
					Description:					
Depth		Matrix Color		Colors	Mottle Abundance/			. .		
(Inches)		(Munsell Moist)	(Munse	ell Moist)	Size/Contrast	Texture, C			ure, etc.	
0-16+	Ар	10YR 4/3					Fi	II		
-										
	1									
	ı			Hydric Sci	I Indicators:	l				
No	Histosol									
No No	_Histic Epip	andon		No No	Concretions High Organic Content	in Curfood lov	or in Cor	dy Soile		
No	Sulfidic Oc			No No	Organic Streaking in S	•	ei III Sai	idy Solis		
No		sture Regime		No	Listed on Local Hydric					
No		Conditions		No	Listed on National Hy					
No		Low-Chroma Colors		INU	Other (Explain in Rem					
	narks:		d crushed a	aenhalt ohe	erved throughout profil					
7.07	iarno.	Onconsolidated illi and	a oradiroa (aopriait obo	crea imoagnoai prom	0.				
			\A/E	TI AND DE	TERMINIATION					
	Llydranh 4:	a Vagatation Process			TERMINATION parks:					
		c Vegetation Present? nd Hydrology Present?	Yes No	Kelli	<u></u>					
		Hydric Soils Present?	No	 						
		riyuno oona ritesent!	INU	 						
Is this San	nplina Point	: Within a Wetland?	No							
Jan	OIIIL	a ffolialia:	 							

DATA FORM: ROUTINE WETLAND DETERMINATION

					Delineation Manu	ıal)				
		Hooper Road and Sul				Date:	12/5/2008			
		East Baton Rouge De			orks	Parish: Ea	ast Baton Ro	ouge		
Inve	estigator(s):	Monica Herrera and B	lake Perkir	ns		State:	Louisiana	l .		
		Circumstances exist o			Yes	Community ID	: Mowed/M	/laintained		
Is the sit		tly disturbed (Atypical			No					
	Is the	e area a potential Prob			No	Plot ID):	3		
		(If needed, explain o	n reverse.)	1						
VEGETAT										
		lant Species	Stratum	Indicator	Dominant P	lant Species	Stratum	Indicator		
Stenotaph	nrum secund	datum	Н	FAC						
D	(D : (On a size of the stress ODI	[AO)A/ [[4000				
		Species that are OBL,	FACW or F	-AC (exclud	ling FAC-):	100%	o .			
Rem	narks:									
-										
HYDROLO	OCV.									
		D + /D 1 1 D			1 147	d 111 1 1 1 P				
X	_Recorded	Data (Describe in Rem	,			tland Hydrology Indic	ators:			
		Stream, Lake, or Tide	Gauge		Primary In					
	X	Aerial Photographs			No No	Inundated	10 la ab a a			
		Other led Data Available			No No	Saturated in Upper 1	2 Inches			
	_ No Record	leu Data Avallable			No No	Water Marks Drift Lines				
Field Obse	orvations:				No	Sediment Deposits				
		ace Water: None	(in.)		No No	Drainage pattern In \	Natlands			
	th to Free W		(in.)			Indicators (2 or more				
			(in.)		No	Oxidized Root Chan				
1	Depth to Saturated Soil: None (in.)				No No	Water-Stained Leave				
					No No	Local Soil Survey Da				
					No	FAC Neutral Test				
						Other (Explain in Re	marks)			
Rem	narks:									
Other: US	GS 7.5-min	ute Topographic Map.								
SOILS										
Soil Se	ries/Phase:	Urban land			Drainage Class:	N/A				
	Subgroup:				Do Field Observations Confirm Mapped Type? N/A					
	<u> </u>			Soil Profile	Description:		, , , , ,			
Depth		Matrix Color		Colors	Mottle Abundance/					
(Inches)	Horizon	(Munsell Moist)	(Munse	ell Moist)	Size/Contrast	Texture, Concret	ions. Structu	ure. etc.		
0-3	Ap1	10YR 4/3	\	/			N/A	,		
4-16+	Ap2	10YR 6/4					N/A			
				Hydric Soil	Indicators:					
No	Histosol			No	Concretions					
No	Histic Epip	edon		No	High Organic Content	in Surface layer in S	andy Soils			
No	Sulfidic Od			No	Organic Streaking in S					
No	_	sture Regime		No	Listed on Local Hydric					
No	Reducing (No	Listed on National Hy					
No	_	Low-Chroma Colors			Other (Explain in Rem					
	narks:									
			WE	TLAND DE	TERMINATION					
	Hydrophytic	c Vegetation Present?	Yes	Rem	arks:					
1		d Hydrology Present?		1						
		Hydric Soils Present?								
1		-								
Is this San	npling Point	Within a Wetland?	No							
				1						

DATA FORM: ROUTINE WETLAND DETERMINATION (1987 COF Wetlands Delineation Manual)

		•		Wetlands	Delineation Manu	ıal)				
		Hooper Road and Sull				Date:		12/5/2008		
		East Baton Rouge De			orks	Parish:		Baton Ro	uge	
Inve		Monica Herrera and B				State:		Louisiana		
		Circumstances exist o			Yes	Commi	unity ID: _	Mowed/M	1aintained	
Is the sit		ntly disturbed (Atypical			No		_			
	Is th	e area a potential Prob			No		Plot ID: _		4	
		(If needed, explain or	n reverse.)							
VEGETAT			0					. .		
		Plant Species	Stratum	Indicator	Dominant P	lant Species		Stratum	Indicator	
Stenotaph	rum secund	gatum	Н	FAC						
										
							-			
Percent of	Dominant	Species that are OBL,	FACW or F	AC (exclud	ling FAC-):		100%			
	narks:	oposios triat are obe,	. 71011 0. 1	710 (Onorac	g 1 7 to).		10070			
HYDROLO	OGY									
X		Data (Describe in Rem	arks):		We	tland Hydrolog	v Indicato	ors:		
		Stream, Lake, or Tide			Primary Inc		,			
	X	Aerial Photographs			No	Inundated				
	X	Other			No	Saturated in U	Jpper 12 !	Inches		
	No Record	ded Data Available		No	Water Marks	• •				
				No	Drift Lines					
Field Obse	ervations:			No Sediment Deposits						
		ace Water: None		No	Drainage patt					
		Vater in Pit: None	Secondary	Indicators (2						
D	Depth to Saturated Soil: None (in.)				No No	Oxidized Roo		ls		
					No No	Water-Stained				
					No No	Local Soil Sui				
					No	FAC-Neutral				
						Other (Explain	n in Rema	arks)		
	narks:	uto Tanagraphia Man								
Other: 03	GS 7.5-IIIII	ute Topographic Map.								
SOILS										
	rico/Dhasas	Doorford oilt loom 0.0) naraant al	0000	Drainaga Class.	computat no	orly drain	a d		
2011 26		Deerford silt loam, 0-2 Glossic Natraqualfs	percent si	opes	Drainage Class: somewhat poorly drained Do Field Observations Confirm Mapped Type? Yes					
	Subgroup.	Olossic Ivaliaqualis		Soil Profile	Description:	ervations Com	πη ινιαρρ	eu Type:	163	
Depth		Matrix Color		Colors	Mottle Abundance/					
(Inches)	Horizon	(Munsell Moist)		Il Moist)	Size/Contrast	Texture, C	Concretion	ns Structu	ire etc	
0-16+	Ap1	10YR 5/4	(IVIGI10C	ii iviolot)	OIZO/ CONTINUOT	TOXIOTO, C	silt lo		110, 010.	
0 101	7.51	10111 0/1					011110	uiii		
				Hydric Soil	Indicators:					
No	Histosol			No	Concretions					
No	Histic Epip	pedon		No	High Organic Content	in Surface lay	er in San	dy Soils		
No	Sulfidic Oc			No	Organic Streaking in S	Sandy Soils		•		
Yes	Aquic Mois	sture Regime		No	Listed on Local Hydric					
No		Conditions		No	Listed on National Hy					
No	Gleyed or	Low-Chroma Colors			Other (Explain in Rem					
Rem	narks:	Unconsolidated fill and	d crushed a	asphalt obs	erved throughout profile	e.				
					TERMINATION					
		c Vegetation Present?	Yes	Rem	arks:					
		nd Hydrology Present?	No							
		Hydric Soils Present?	No	<u> </u>						
l		14841 1 144 14 14		ļ						
Is this San	npling Point	Within a Wetland?	No							
1				1						

DATA FORM: ROUTINE WETLAND DETERMINATION (1987 COF Wetlands Delineation Manual)

		\		Wetlands	Delineation Manu					
		Hooper Road and Sull				Date:		12/5/2008		
		East Baton Rouge De			orks	Parish:	Eas	t Baton Ro		
Inve		Monica Herrera and B		าร		State:		Louisiana		
		Circumstances exist o			Yes	Commi	unity ID:	Mowed/N	/laintained	
Is the sit		ntly disturbed (Atypical S			No					
	ls th	e area a potential Prob			No		Plot ID:		5	
		(If needed, explain or	n reverse.)							
VEGETAT				T			1			
		Plant Species	Stratum	Indicator	Dominant P	lant Species		Stratum	Indicator	
Quercus v			<u>T</u>	FACU+						
Pinus taed			T	FAC						
Ligustrum		-l - t	S	FAC						
Stenotaph	rum secun	datum	<u>H</u>	FAC						
-										
Doroont of	Dominant	Species that are OBL,	EAC\A/ or E	AC (ovolue	ling EAC \		75%			
	narks:	Species that are OBL,	FACW OF F	AC (exclud	iilig FAC-).		15%			
Ken	iai no.									
-										
HYDROLO	ocy									
		Data (Dasariba in Dara			\\/ 0	lond Lludrolon	u Indiaat	0.01		
X	_ Recorded	Data (Describe in Rem				tland Hydrolog	ly indicat	ors.		
	X	Stream, Lake, or Tide Aerial Photographs	Gauge		Primary Ind No	Inundated				
	X	Other		No	Saturated in U	Innor 12	Inches			
		ded Data Available	No	Water Marks	opper 12	ITICHES				
	No Necorded Data Available				No	Drift Lines				
Field Obse	envations:				No	Sediment Dep	nocite			
		ace Water: None	(in.)		No	Drainage patt		atlands		
				Indicators (2						
	Depth to Free Water in Pit: None (in.) Depth to Saturated Soil: None (in.)				No	Oxidized Roo				
1	Depth to Saturated Soil. None (in.)				No	Water-Staine				
					No	Local Soil Su				
					No	FAC-Neutral	•	a		
						Other (Explain		arks)		
Rem	narks:				<u>l</u>	Otrioi (Explain	11 111 1 (0111	arnoj		
		ute Topographic Map.								
SOILS										
	ries/Phase:	Urban land			Drainage Class:	N/A				
0000	Subgroup:	-			Do Field Observations Confirm Mapped Type? N/A					
		•		Soil Profile	Description:			71 -	-	
Depth		Matrix Color		Colors	Mottle Abundance/					
(Inches)	Horizon	(Munsell Moist)		ell Moist)	Size/Contrast	Texture. 0	Concretio	ns, Structu	ure. etc.	
0-16+	Ар	10YR 6/3	,			,	fi		,	
				Hydric Soil	Indicators:					
No	Histosol			No	Concretions					
No	Histic Epip	pedon		No	High Organic Content	in Surface lay	er in Sar	ndy Soils		
No	Sulfidic Od	dor		No	Organic Streaking in S	•		•		
No		sture Regime		No	Listed on Local Hydric					
No		Conditions		No	Listed on National Hy					
No		Low-Chroma Colors			Other (Explain in Rem					
Rem	narks:	Unconsolidated fill and	d shale obs	served throu	uahout profile.	,				
					<u>J</u> ,					
			WE	TLAND DE	TERMINATION					
	Hydronhyti	c Vegetation Present?	Yes		arks:					
		nd Hydrology Present?	No	1.0///						
	v v Ctiai	Hydric Soils Present?	No							
		, 50110 1 10001111	110	l						
Is this Sam	npling Point	: Within a Wetland?	No							
1		a rroudiui	110	1						

DATA FORM: ROUTINE WETLAND DETERMINATION

		(19	87 COE	Wetlands	Delineation Manu	ıal)					
F	Project/Site:	Hooper Road and Sull	livan Road			Date:		12/5/2008			
Applic	ant/Owner:	East Baton Rouge De	partment o	f Public Wo	orks	Parish:	Eas	st Baton Ro	ouge		
Inve	estigator(s):	Monica Herrera and B	lake Perkir	าร		State:		Louisiana			
	Do Normal	Circumstances exist o	n the site?		Yes	Commu	nity ID:	Mowed/N	/laintained		
Is the si	te significan	itly disturbed (Atypical	Situation)?		No						
	Is th	e area a potential Prob	lem Area?		No	1	Plot ID:	(6		
		(If needed, explain or									
VEGETAT	TION										
	Dominant P	lant Species	Stratum	Indicator	Dominant P	lant Species		Stratum	Indicator		
	nrum secund		Н	FAC		•					
Lamium n	naculatum		Н	NI							
Percent of	f Dominant :	Species that are OBL,	FACW or F	AC (exclud	ling FAC-):		100%				
Ren	narks:										
HYDROL	OGY										
Х	Recorded	Data (Describe in Rem	arks):		Wet	tland Hydrology	/ Indicat	tors:			
	_	Stream, Lake, or Tide			Primary Inc						
	X	Aerial Photographs	•		No	Inundated					
	X	Other		No	Saturated in U	pper 12	2 Inches				
	No Record	led Data Available		No	Water Marks						
	_		No	Drift Lines							
Field Obs	ervations:		No	Sediment Dep							
D	epth of Surf	ace Water: None		No Drainage pattern In Wetlands							
		/ater in Pit: None	Secondary	Indicators (2 c	r more	required):					
D	epth to Satu	urated Soil: None	No	Oxidized Root							
					No	Water-Stained					
					No	Local Soil Sur		a			
					No	FAC-Neutral T					
<u> </u>						Other (Explain	in Rem	narks)			
	narks:										
Other: US	GS 7.5-min	ute Topographic Map.									
22:: 2											
SOILS											
Soil Se	ries/Phase:	Dexter very fine sandy	/ loam,1-39	% slopes	Drainage Class: well drained						
	Subgroup:	Ultic Hapludalfs			Do Field Observations Confirm Mapped Type? Yes						
		1			Description:						
Depth		Matrix Color		Colors	Mottle Abundance/						
(Inches)	Horizon	(Munsell Moist)	(Munse	ell Moist)	Size/Contrast	Texture, C			ure, etc.		
0-4	Ар	10YR 5/3						oam			
5-16+	Bw	7.5YR 5/6	10Y	R 6/3	C/M/D		Silt I	oam			
	1										
<u> </u>					I Indicators:						
No	_Histosol			No No	Concretions						
No	Histic Epip			No No	High Organic Content		er in Sa	ndy Soils			
No	_Sulfidic Oc			No No	Organic Streaking in S	•					
No		sture Regime		No No	Listed on Local Hydric						
No	_Reducing			No	Listed on National Hy						
No		Low-Chroma Colors			Other (Explain in Rem	narks)					
Ren	narks:										
			WE	TLAND DE	TERMINATION						
	Hydrophytic	c Vegetation Present?	Yes	Rem	arks:						
1		nd Hydrology Present?	No	1							
		Hydric Soils Present?	No								
Is this San	npling Point	Within a Wetland?	No								
1				I							

DATA FORM: ROUTINE WETLAND DETERMINATION (1987 COF Wetlands Delineation Manual)

		(19	87 COE	Wetlands	Delineation Manu	ıal)				
F	Project/Site:	Hooper Road and Sull	livan Road			Date:		12/5/2008		
Applic	cant/Owner:	East Baton Rouge De	partment o	f Public Wo	orks	Parish:	East	Baton Ro	uge	
		Monica Herrera and B				State:	-	Louisiana		
	Do Normal	Circumstances exist o	n the site?		Yes	Commi	unity ID:	Mowed/M	laintained	
Is the si	te significan	itly disturbed (Atypical S	Situation)?		No		_			
	Is th	e area a potential Prob	lem Area?		No		Plot ID:		7	
		(If needed, explain or	n reverse.)							
VEGETAT	ΓΙΟΝ									
	Dominant P	lant Species	Stratum	Indicator	Dominant P	lant Species		Stratum	Indicator	
Pinus taed	da	·	T	FAC		•				
Ilex vomite	oria		S	FAC						
Stenotaph	nrum secund	datum	Н	FAC						
		Species that are OBL,	FACW or F	FAC (exclud	ling FAC-):		100%			
Ren	narks:									
HYDROL										
Х	_Recorded	Data (Describe in Rem				tland Hydrolog	y Indicato	ors:		
		Stream, Lake, or Tide	Gauge		Primary Inc					
	X	Aerial Photographs			No No	Inundated				
	X	Other			Saturated in U	Jpper 12 I	Inches			
	_No Record	ded Data Available			Water Marks					
					Drift Lines					
Field Obs				No Sediment Deposits						
	epth of Surf			No Drainage pattern In Wetlands Secondary Indicators (2 or more required):						
		/ater in Pit: None								
	epth to Sati	urated Soil: None		No No	Oxidized Roo		ls			
					No No	Water-Stained				
					No No	Local Soil Sui				
					Yes	FAC-Neutral				
						Other (Explain	n in Rema	arks)		
	narks:	ota Tanananahir Man								
Other: US	GS 7.5-min	ute Topographic Map.								
SOILS										
	rice/Dhases	Douter very fine send	, loom 1 20	/ alanaa	Drainaga Class	wall drained				
Son Se		Dexter very fine sandy Ultic Hapludalfs	/ 10am, 1-37	% slopes	Drainage Class: well drained					
-	Subgroup.	Ullic Hapiuualis		Coil Drofilo	Do Field Observations Confirm Mapped Type? Yes le Description:					
Depth	1	Matrix Color		Colors	Mottle Abundance/					
	Horizon	(Munsell Moist)		ell Moist)	Size/Contrast	Texture, C	Concretion	ne Structi	ire etc	
(Inches) 0-3	Ap	10YR 5/4	(IVIGI13C	ii woist)	OIZC/OOTHIASI	TOXIUIC, C	silt lo		110, 010.	
4-16+	Bw	7.5YR 5/6					silt lo			
7 101		7.01100					311110	um		
	1									
	1			Hvdric Soil	Indicators:					
No	Histosol			No	Concretions					
No	Histic Epip	pedon		No	High Organic Content	in Surface lav	er in San	dv Soils		
No	Sulfidic Od			No	Organic Streaking in S			-,		
No	_	sture Regime		No	Listed on Local Hydric					
No		Conditions		No	Listed on National Hyd					
No		Low-Chroma Colors			Other (Explain in Rem					
	narks:									
			WF	TI AND DE	TERMINATION					
 	Hydrophyti	c Vegetation Present?	Yes		narks:					
		nd Hydrology Present?	No	1.611						
		Hydric Soils Present?		1						
		yana aana i ioaanti	110	1						
Is this San	nplina Point	Within a Wetland?	No							
	,									

DATA FORM: ROUTINE WETLAND DETERMINATION (1987 COF Wetlands Delineation Manual)

		\		Wetlands	Delineation Manu					
		Hooper Road and Sull				Date:		12/5/2008		
Applic	ant/Owner:	East Baton Rouge De	partment o	f Public Wo	orks	Parish:	Eas	t Baton Ro	ouge	
Inve	estigator(s):	Monica Herrera and B	lake Perkir	าร		State: Louisiana				
	Do Normal	Circumstances exist o	n the site?		Yes	Comm	unity ID:	Mowed/N	/laintained	
Is the sit	te significan	itly disturbed (Atypical S	Situation)?		No					
		e area a potential Prob			No		Plot ID:		8	
		(If needed, explain or					-			
VEGETAT	TION		•							
	Dominant P	lant Species	Stratum	Indicator	Dominant P	lant Species		Stratum	Indicator	
Ulmus am			T	FACW				o. a.a	a.cato.	
	is carolinian	nus	H	FACW						
Solidago a			H	FACU+						
	m capillifoliu	ım	H	FACU						
	halepense		H	FACU						
	le umbellat	а	H	OBL						
	on glomera		H	FACW+						
Eleocharis			H	OBL						
		Species that are OBL,			ling FAC-):		63%		1	
	narks:	Hydrophytic vegetation					0070			
71077	iarro.	Trydrophlytic vegetation	1 13 10311101	ca to roads	ide diteri.					
HYDROLO)CV									
		Data (Danariha in Dara			I Wat	Hand Lludralas	n, Indiaat	0.01		
X	_ Recorded	Data (Describe in Rem	,			tland Hydrolog	jy maicai	ors.		
		Stream, Lake, or Tide	Gauge		Primary Inc					
	X	Aerial Photographs			No No	Inundated	Jan au 40	la ala a a		
		Other				Saturated in		inches		
	_ No Record	ded Data Available			Water Marks					
Field Ohe				No No	Drift Lines	:				
Field Obse		ana Matau. Nama		No Sediment Deposits No Drainage pattern In Wetlands						
		ace Water: None	Secondary Indicators (2 or more required):							
	Depth to Free Water in Pit: None (in.)									
D	Depth to Saturated Soil: None (in.)					Oxidized Roc				
						Water-Staine				
						Local Soil Su	•	а		
					Yes	FAC-Neutral		1 \		
						Other (Explai	n in Rem	arks)		
	narks:									
Other: US	GS 7.5-min	ute Topographic Map.								
SOILS										
Soil Se		Gilbert silt loam, 0-1 p	ercent slop	oes	Drainage Class:	poorly draine	d			
	Subgroup:	Typic Glossaqualfs			Do Field Observations Confirm Mapped Type? Yes					
			,	Soil Profile	Description:					
Depth		Matrix Color	Mottle	Colors	Mottle Abundance/					
(Inches)	Horizon	(Munsell Moist)	(Munse	ell Moist)	Size/Contrast	Texture, 0	Concretio	ns, Structu	ure, etc.	
0-5	Ар	10YR 5/3					silt lo	oam		
6-16+	Eg	10YR 6/2	10Y	R 4/6	C/M/D		silt lo	oam		
				Hydric Soil	Indicators:					
No	Histosol			No	Concretions					
No	Histic Epip	pedon		No	High Organic Content	in Surface lav	er in Sar	ndy Soils		
No	Sulfidic Od			No	Organic Streaking in S		, c c a.	,		
Yes		sture Regime		Yes	Listed on Local Hydric					
No		Conditions		Yes	Listed on National Hyd					
No		Low-Chroma Colors			Other (Explain in Rem					
	narks:	LOW Officina Colors			Other (Explain in Ren	iaiks)				
I Con	iai ks.									
	11	a Manatathar B			TERMINATION					
		c Vegetation Present?	Yes	Rem	arks:					
		nd Hydrology Present?	No							
		Hydric Soils Present?	Yes							
Is this San	npling Point	Within a Wetland?	No							
				•						

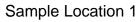
APPENDIX B SITE PHOTOGRAPHS









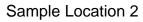














PROVIDENCE









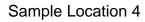











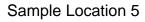


































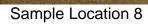
















Northerly view of Drainage Feature 1



Southerly view of Drainage Feature 1



Northerly view of Drainage Feature 2



Southerly view of Drainage Feature 2



Northerly view of Drainage Feature 3



Southerly view of Drainage Feature 3




Northerly view of Drainage Feature 4



Southerly view of Drainage Feature 4



Northerly view of Drainage Feature 5



Easterly view of Drainage Feature 5

Appendix **D**

Solicitation of Views

January 7, 2013 Solicitation of Views



STATE OF LOUISIANA DEPARTMENT OF TRANSPORTATION AND DEVELOPMENT P.O. Box 94245



BOBBY JINDAL GOVERNOR Baton Rouge, Louisiana 70804-9245 www.dotd.la.gov 225.242.4502

SHERRI H. LEBAS, P.E. SECRETARY

January 7, 2013

STATE PROJECT NO: H.002320 SULLIVAN ROAD (WAX – HOOPER) ROUTE LA 3034 EAST BATON ROUGE PARISH

TO: Solicitation of Views Mailing List

SUBJECT: SOLICITATION OF VIEWS

Early in the planning stages of a transportation facility, views from federal, state, and local agencies, organizations, and individuals are solicited. The special expertise of these groups can assist DOTD with the early identification of possible adverse economic, social, or environmental effects or concerns. Your assistance in this regard will be appreciated.

Due to the earliness of this request for your views, very limited data concerning the proposed project exists. We have, however, attached a map showing the general location of the proposed project, along with a preliminary project description.

It is requested that you review the attached information and furnish us with your views and comments by **February 8, 2013**. Replies should be addressed to LA DOTD; Environmental Engineer Administrator; P.O. Box 94245; Baton Rouge, Louisiana 70804-9245. Please reference the State Project Number in your reply.

If you have any questions or require additional information, please contact Cyndi Bowman at 225.242.4510.

Sincerely,

んぐ Noel Ardoin

Environmental Engineer Administrator

NV

Attachments NA/clb

cc:

District Administrator

District Traffic Operations Engineer

PRELIMINARY PROJECT DESCRIPTION

STATE PROJECT NO: H.002320 SULLIVAN ROAD (WAX – HOOPER) ROUTE LA 3034 EAST BATON ROUGE PARISH

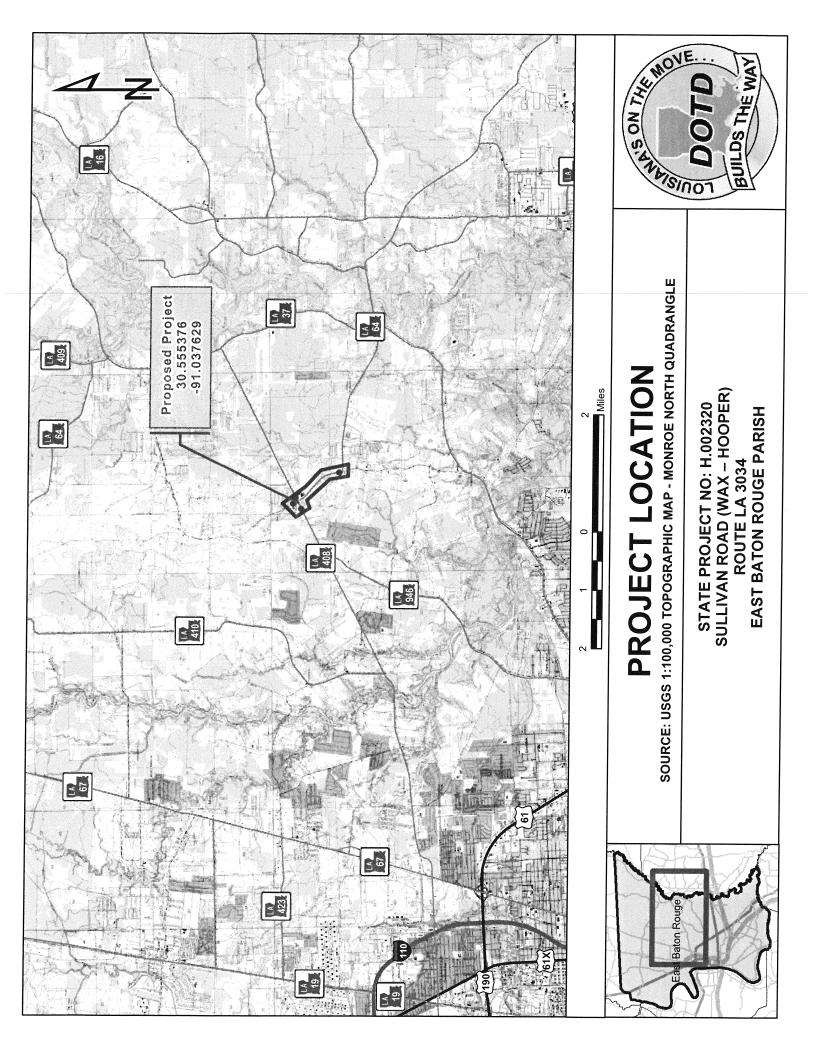
The Louisiana Department of Transportation and Development (LDOTD) is proposing to widen LA 3034 (Sullivan Road) from Central Woods Avenue to just past Hooper Road in East Baton Rouge Parish. The proposed project begins on Sullivan Road just north of Wax Road (30.543958, -91.028835 DD) and proceeds northwest to the intersection of Hooper Road (30.555376, -91.037629 DD). The proposed project is located in Sections 5 & 68 of Township 06S Range 02E.

The existing roadway consists of two 10-foot wide lanes with shoulders, open ditches, and no median. The proposed widening project would be constructed approximately along the existing center line of the roadway with additional required right-of-way on both sides. The new roadway would have a 106-foot clear roadway consisting of four 12-foot travel lanes; a 10-foot wide (maximum) raised median with J-turns; and a 24-foot clear zone consisting of 8-foot shoulders (including 6-foot sidewalks) and a 16-foot clear area on each side. The new roadway would be constructed with concrete curb and gutter drains and a subsurface drainage system. Intersection improvements to LA 408 (Hooper Road) are also proposed to approximately 750 feet west of the Sullivan Road intersection, which includes widening to accommodate turn lanes.

LA 3034 (Sullivan Road) would remain open and through and local traffic will be maintained at all times. Overall project length would be approximately 1.16 miles.

Average Daily Traffic values for LA 3034 are 26,775 vehicles per day for 2012 and would be 37,869 for 2032. LA 3034 is classified as an urban arterial collector (UA-2). Additional right-of-way would be required. Relocations are anticipated.

It is anticipated that this project would be environmentally processed as an Environmental Exclusion.



US House of Representatives

U.S. House of Representatives (District 1) Honorable Steve Scalise 201 S. Cate St. Suite E Hammond, LA 70403

U.S. House of Representatives (District 2) Honorable Richmond Cedric 2021 Lakeshore Dr. Suite 309 New Orleans, LA 70122

U.S. House of Representatives (District 3) Honorable Jeff Landry 423 Lafayette St. Suite 107 Houma, LA 70360

U.S. House of Representatives (District 4) Honorable John Fleming 6425 Youree Dr. Suite 350 Shreveport, LA 71105

U.S. House of Representatives (District 5) Honorable Rodney Alexander 1900 Stubbs Ave Suite B Monroe, LA 71201

U.S. House of Representatives (District 6) Honorable Bill Cassidy 5555 Hilton Ave Suite 100 Baton Rouge, LA 70808

U.S. House of Representatives (District 7) Honorable Charles W. Boustany Jr. 800 Lafayette St Suite 1400 Lafayette, LA 70501

US Senate

United States Senate Senator David Vitter 2800 Veterans Memorial Blvd Suite 201 Metairie, LA 70002

United States Senate Senator Mary Landrieu Hale Boggs Federal Building 500 Poydras St. Rm. 1005 New Orleans, LA 70130

Dept of Agriculture and Forestry

Department of Agriculture and Forestry Office of Soil/Water Conservation P.O. Box 3554 Baton Rouge, LA 70821

Department of Agriculture and Forestry Office of Forestry P.O. Box 1628 Baton Rouge, LA 70821

Coalition to Restore Coastal LA

Coalition to Restore Coastal Louisiana Steven Peyronnin, Executive Director 6160 Perkins Rd. Suite 225 Baton Rouge, LA 70808

Coast Guard

8th Coast Guard District District Commander Hale Boggs Federal Building 500 Poydras St. New Orleans, LA 70130

<u>Dept of Culture Recreation</u> <u>and Tourism</u>

Department of Culture Recreation & Tourism Division of Archaeology P.O. Box 44247 Capitol Annex 3rd Baton Rouge, LA 70804

Department of Culture Recreation & Tourism Office of State Parks P.O. Box 44426 Baton Rouge, LA 70804

Division of Administration

Division of Administration State Land Office P.O. Box 44124 Baton Rouge, LA 70804

Division of Administration State Planning Office P.O. Box 94095 Baton Rouge, LA 70804

Dept of Economic Development

Department of Economic Development Office of Business Development P.O. Box 94185 Baton Rouge, LA 70804

Environmental Protection Agency

Environmental Protection Agency Source Water Protection (6WQ-S) 1445 Ross Ave Dallas, TX 75202-2733

Environmental Protection Agency Federal Activities BR (6E-F) 1445 Ross Ave Dallas, TX 75202-2733

Dept of Environmental Quality

Would like emailed version LA Department of Environmental Quality Beth Altazan-Dixon, Office of the Secretary P.O. Box 4301 Baton Rouge, LA 70821

Federal Transit Administration

Federal Transit Administration Region 6 819 Taylor St. Rm. 8A36 Fort Worth, TX 76102

FEMA

FEMA Region VI 800 North Loop 288 Denton, TX 76209

US Fish & Wildlife Service

U.S. Fish & Wildlife Service 646 Cajun Dome Blvd. Suite 400 Lafayette, LA 70506

LA Forestry

Louisiana Forestry Association Executive Director P.O. Box 5067 Alexandria, LA 71301

LA Good Roads

Louisiana Good Roads Association P.O. Box 3713 Baton Rouge, LA 70821

Dept of Health and Hospitals

Department of Health and Hospitals Tenney Sibley, Chief Sanitarian 628 N. 4th St. Baton Rouge, LA 70802

Department of Health and Hospitals Division of Environmental Health ATTN: Steven Davis, P.E. P.O. Box 4489 Baton Rouge, LA 70821

Indian Tribe Offices

Office of Indian Affairs Director P.O. Box 94004 Baton Rouge, LA 70804

State Mailing List: Last Updated December 14, 2012

Inter-Tribal Council of Louisiana, INC Kevin Billiot, Director 8281 Goodwood Blvd. Suite I-2 Baton Rouge, LA 70808

Coushatta Tribe of Louisiana P.O. Box 818 Elton, LA 70532

Jena Band of Choctaw Indians P.O. Box 14 Jena, LA 71342

Mississippi Band of Choctaw Indians 101 Industrial Rd Choctaw, MS 39350

Tunica-Biloxi Tribe of Louisiana P.O. Box 1589 Marksville, LA 71351

Dept of Interior

U.S. Geological Survey 3535 S. Sherwood Forest Suite 120 Baton Rouge, LA 70806

U.S. National Park Service Southeast Region 100 Alabama St., SW 1924 Building Atlanta, GA 30303

<u>LSU</u>

Louisiana State University Sea Grant Legal Advisory Service James G Wilkins 227B Sea Grant Building Baton Rouge, LA 70803

Dept of Natural Resources

Louisiana Department of Natural Resources Office of Conservation 617 N. 3rd St. Baton Rouge, LA 70802 Louisiana Department of Natural Resources Office of Mineral Resources P.O. Box 2827 Baton Rouge, LA 70821

Natural Resources Service

Natural Resources Conservation Service Kevin D. Norton 3737 Government St. Alexandria, LA 71302

Dept of Public Safety

Department of Public Safety Highway Safety Commission P.O. Box 66336 Baton Rouge, LA 70896

Wildlife & Fisheries

Department of Wildlife & Fisheries Louisiana Natural Heritage Program P.O. Box 98000 Baton Rouge, LA 70898

Intradepartmental

Floodplain Management Program Susan Veillon → District 64

E B R Parish Mailing List ***Updated 01/07/2013***

Hon. Regina Ashford Barrow LA House of Representatives (District 29) 4811 Harding Blvd. Baton Rouge, LA 70811

Honorable Alfred C Williams LA House of Representatives (District 61) 701 S. Acadian Thwy Baton Rouge, LA 70806

Honorable Kenneth E Havard LA House of Representatives (District 62) P.O. Box 217 Jackson, LA 70748

Hon Dalton Honre LA House of Representatives (District 63) 8776 Scenic Highway Baton Rouge, LA 70807

Hon Valarie Hodges LA House of Representatives (District 64) 35055 La Hwy 16, Suite 2a Denham Springs, LA 70706

Hon Clifton "Clif" R. Richardson LA House of Representatives (District 65) P.O. Box 78280 Baton Rouge, LA 70837

Hon. Hunter Greene LA House of Representatives (District 66) 8708 Jefferson Hwy., Ste. B Baton Rouge, LA 70809

Honorable Patricia Haynes Smith LA House of Representatives (District 67) 251 Florida St. Ste. 300 Baton Rouge, LA 70801 Honorable Stephen F. Carter LA House of Representatives (District 68) 3115 Old Forge Baton Rouge, LA 70808

Honorable Erich Edward Ponti LA House of Representatives (District 69) 7341 Jefferson Hwy, Suite J Baton Rouge, LA 70806

Honorable Franklin J. Foil LA House of Representatives (District 70) 320 Somerulos St. Baton Rouge, LA 70802

Hon. Edward C. "Ted" James II LA House of Representatives (District 101) 3552 Monterrey Blvd. Baton Rouge, LA 70814

Hon. Mack "Bodi" White The State Senate (District 6) 808 O'Neal Ln. Baton Rouge, LA 70816

Honorable Dale Erdey The State Senate (District 13) P.O. Box 908 Livingston, LA 70754

Honorable Yvonne Dorsey-Colomb The State Senate (District 14) 1520 Thomas H. Delpit Ste. 226 Baton Rouge, LA 70802

Hon Sharon Weston Broome The State Senate (District 15) P.O. Box 52783 Baton Rouge, LA 70892-2783

15 DISTRICTS -1- 6 SENATORS

Honorable Dan Claitor The State Senate (District 16) 7520 Perkins Rd, Suite 160 Baton Rouge, LA 70808

Honorable Rick Ward The State Senate (District 17) P.O. Box 94183 Baton Rouge, LA 70804

Mayor Melvin "Kip" Holden City of Baton Rouge P.O. Box 1471 Baton Rouge, LA 70821

Chamber Of Commerce Baton Rouge Area 564 Laurel Street Baton Rouge, LA 70801

East Baton Rouge Parish School Board P.O. Box 2950 Baton Rouge, LA 70821

Baton Rouge Police Dept. P.O. Box 2406 Baton Rouge, LA 70821

EBR City Planning Commission Planning Director P.O. Box 1471 Baton Rouge, LA 70821

Capital Area Groundwater Conservation Commission 3535 S. Sherwood Forest Blvd. #137 Baton Rouge, LA 70816

Greater Baton Rouge Port Comm. P.O. Box 380 Port Allen, LA 70767-0380

Capital Region Planning Comm 333 N. 19th St. P.O. Box 3355 Baton Rouge, LA 70821 Greater Gonzales Chamber of Commerce P.O. Box 1204 Gonzales, LA 70707-1204

Capital Soil & Water Conservation Dist. Of LA 2191A Tower Street Denham Springs, LA 70726

Louisiana State Police Troop A 17801 Highland Road Baton Rouge, LA 70810

Dept. of Emergency Management Emergency Operations Center P.O. Box 1471 Baton Rouge, LA 70821

E. B. R. Parish Sheriff P.O. Box 2406 Baton Rouge, LA 70821

St. Francisville Planning Commission P.O. Box 400 St. Francisville, LA 70775

EBR Metro Parish Council P.O. Box 1471 Baton Rouge, LA 70821

Ms. Karen Oberlies Dept Of The Army – Tech Support P.O. Box 60267 New Orleans, LA 70538

Executive Director Capitol Transportation Corp. 2250 Florida Boulevard Baton Rouge, LA 70802

Amite River Basin Commission 3535 South Sherwood Forest Blvd, Ste. 135 Baton Rouge, LA 70816

EBR Parish City Government P.O. Box 1471 Baton Rouge, LA 70821 Baton Rouge Bicycle Club P.O. Box 253 Baton Rouge, LA 70821

Baton Rouge Green Association 448 N 11th Street Baton Rouge, LA 70802-4607

Chitimacha Tribe 155 Chitimacha Loop Road Charenton, LA 70523

Alabama Coushatta Tribe of TX 571 State Park St. 65 Livingston, TX 77351

Choctaw Nation of Oklahoma Ian Thompson Phd, Rpa P.O. Box 1210 Durant, OK 74702-1210

Seminole Nation of Oklahoma Natalie Deere, Historic Preservation Officer P.O. Box 1498 Wewoka, OK 74884

Seminole Tribe of Florida THPO 30290 Josie Billie Hwy PMB 1004 Clewiston, FL 33440

United States Department of Agriculture



Natural Resources Conservation Service 3737 Government Street Alexandria, LA 71302

(318) 473-7751 Fax: (318) 473-7626

January 15, 2013

Noel Ardoin DOTD P.O. Box 94245 Baton Rouge, LA 70804-9245

RE: Sullivan - Hooper Road - State Project No.: H.002320

Dear Mr. Noel:

I have reviewed the above referenced project for potential requirements of the Farmland Protection Policy Act (FPPA) and potential impact to Natural Resource Conservation Service projects in the immediate vicinity.

Projects are subject to FPPA requirements if they may irreversibly convert farmland (directly or indirectly) to nonagricultural use and are completed by a federal agency or with assistance from a federal agency. For the purpose of FPPA, farmland includes prime farmland, unique farmland, and land of statewide or local importance. Farmland subject to FPPA requirements can be forest land, pastureland, cropland, or other land, but not water or urban built-up land.

The project map submitted with your request indicates that the proposed construction areas are within urban areas and therefore is exempt from the rules and regulations of the Farmland Protection Policy Act (FPPA)—Subtitle I of Title XV, Section 1539-1549.

For specific information about the soils found in the project area, please visit our Web Soil Survey at the following location:

http://websoilsurvey.nrcs.usda.gov/

Please direct all future correspondence to me at the address shown above.

Respectfully,

ACTING FOR

Kevin D. Norton

State Conservationist



DEPARTMENT OF THE ARMY

NEW ORLEANS DISTRICT, CORPS OF ENGINEERS P. O. BOX 60267 NEW ORLEANS, LOUISIANA 70160-0267

REPLY TO ATTENTION OF FEB 0 1 2013

Operations Division Operations Manager, Completed Works

Mr. Noel Ardoin Environmental Engineer Administrator LA DOTD P.O. Box 94245 Baton Rouge, Louisiana 70804-9245

Dear Mr. Ardoin:

This is in response to your Solicitation of Views request dated January 7, 2013, concerning the widening of LA 3034 (Sullivan Road) from Central Woods Avenue to just past Hooper Road, in East Baton Rouge Parish, Louisiana (State Project No. H.002320).

We have reviewed your request for potential Department of the Army regulatory requirements and impacts on any Department of the Army projects.

We do not anticipate any adverse impacts to any Corps of Engineers projects.

Based on review of recent maps, aerial photography, and soils data, we have determined that this property is not in a wetland subject to Corps of Engineers jurisdiction. A Department of the Army permit under Section 404 of the Clean Water Act will not be required for the deposition or redistribution of dredged or fill material on this site.

You are advised that this approved jurisdictional determination is valid for a period of five years from the date of this letter unless new information warrants revision prior to the expiration date or the District Commander has identified, after public notice and comment, that specific geographic areas with rapidly changing environmental conditions merit re-verification on a more frequent basis.

Off-site locations of activities such as borrow, disposals, haul-and detour-roads and work mobilization site developments may be subject to Department of the Army regulatory requirements and may have an impact on a Department of the Army project.

Please contact Mr. Robert Heffner, of our Regulatory Branch by telephone at (504) 862-1288, or by e-mail at Robert.A.Heffner@usace.army.mil for questions concerning wetlands determinations or need for on-site evaluations. Questions concerning regulatory permit requirements may be addressed to Mr. John Herman by telephone at (504) 862-1581 or by e-mail at John.M.Herman@usace.army.mil.

Future correspondence concerning this matter should reference our account number MVN-2013-00182-SU. This will allow us to more easily locate records of previous correspondence, and thus provide a quicker response.

Sincerely,

Karen L. Clement Solicitation of Views Manager



ALABAMA-COUSHATTA TRIBE OF TEXAS

571 State Park Road 56 • Livingston, Texas 77351 • (936) 563-1100

February 1, 2013

LA DOTD Environmental Engineer Administrator P.O. Box 94245 Baton Rouge, LA 70804-9245

Dear Engineer:

On behalf of the Alabama-Coushatta Tribe, our appreciation is expressed on your efforts to consult us regarding H002320 LA 3034 road widening in East Baton Rouge Parish.

Our Tribe maintains ancestral associations throughout the state of Louisiana despite the absence of written records to completely identify Tribal activities, villages, trails, or grave sites. However, it is our objective to ensure significances of American Indian ancestry, especially of Alabama-Coushatta origin, are administered with the utmost considerations.

Upon review of your January 7, 2013 submission, no known impacts to cultural assets of the Alabama-Coushatta Tribe of Texas are anticipated in conjunction with this proposal. In the event of inadvertent discovery of human remains and/or archaeological artifacts, activity in proximity to the location must cease and appropriate authorities, including this office, notified without delay for additional consultations.

Should you require further assistance regarding this matter, please do not hesitate to contact us.

Respectfully submitted,

Bryant J. Celestine

Historic Preservation Officer

Telephone: 936 – 563 – 1181

celestine.bryant@actribe.org

Fax: 936 - 563 - 1183



Choctaw Nation of Oklahoma

P.O. Box 1210 • Durant, OK 74702-1210 • (580) 924-8280

Gregory E. Pyle Chief

Gary Batton
Assistant Chief

February 12, 2012

Noel Ardoin
State of Louisiana
Department of Transportation and Development
P.O. Box 94245
Baton Rouge, LA 70804-9245

RE: LA DOT, State Project No. H.002320, Sullivan Road, Route LA 3034, East Baton Rouge Parish, LA

Dear Mr. Ardoin,

Thank you for your correspondence regarding the above referenced project. East Baton Rouge Parish is within the historic area of interest to the Choctaw Nation of Oklahoma. Please provide our office with a copy of the cultural resource survey for this project. Also wee request your official finding based on your background research as to whether there are "No historic properties", "No Effect" to historic properties, "No Adverse Effect" to historic properties within the APE for this project. Please feel free to contact me with any questions or concerns.

Sincerely,

Dr. Ian Thompson Director, Historic Preservation Department Tribal Archaeologist, NAGPRA Specialist Choctaw Nation of Oklahoma PO Drawer 1210

Durant, OK 74701

Johnnie Jacobs

Section 106 Coordinator

United States Department of Agriculture



Natural Resources Conservation Service 3737 Government Street Alexandria, LA 71302

(318) 473-7751 Fax: (318) 473-7626

January 15, 2013

Noel Ardoin DOTD P.O. Box 94245 Baton Rouge, LA 70804-9245

RE: Sullivan - Hooper Road - State Project No.: H.002320

Dear Mr. Noel:

I have reviewed the above referenced project for potential requirements of the Farmland Protection Policy Act (FPPA) and potential impact to Natural Resource Conservation Service projects in the immediate vicinity.

Projects are subject to FPPA requirements if they may irreversibly convert farmland (directly or indirectly) to nonagricultural use and are completed by a federal agency or with assistance from a federal agency. For the purpose of FPPA, farmland includes prime farmland, unique farmland, and land of statewide or local importance. Farmland subject to FPPA requirements can be forest land, pastureland, cropland, or other land, but not water or urban built-up land.

The project map submitted with your request indicates that the proposed construction areas are within urban areas and therefore is exempt from the rules and regulations of the Farmland Protection Policy Act (FPPA)—Subtitle I of Title XV, Section 1539-1549.

For specific information about the soils found in the project area, please visit our Web Soil Survey at the following location:

http://websoilsurvey.nrcs.usda.gov/

Please direct all future correspondence to me at the address shown above.

Respectfully,

Kevin D. Norton

State Conservationist

ACTING FOR



STATE OF LOUISIANA **DEPARTMENT OF TRANSPORTATION AND DEVELOPMENT**

P.O. Box 94245





SHERRI H. LEBAS, P.E. SECRETARY

BOBBY JINDAL GOVERNOR

January 7, 2013

STATE PROJECT NO: H.002320 SULLIVAN ROAD (WAX - HOOPER) **ROUTE LA 3034** EAST BATON ROUGE PARISH

TO: Solicitation of Views Mailing List

No known historic properties will be affected by this undertaking. This effect determination could change should new information come to our attention.

Pam Breaux

State Historic Preservation Officer

SUBJECT: SOLICITATION OF VIEWS

Early in the planning stages of a transportation facility, views from federal, state, and local agencies, organizations, and individuals are solicited. The special expertise of these groups can assist DOTD with the early identification of possible adverse economic, social, or environmental effects or concerns. Your assistance in this regard will be appreciated.

Due to the earliness of this request for your views, very limited data concerning the proposed project exists. We have, however, attached a map showing the general location of the proposed project, along with a preliminary project description.

It is requested that you review the attached information and furnish us with your views and comments by February 8, 2013. Replies should be addressed to LA DOTD; Environmental Engineer Administrator; P.O. Box 94245; Baton Rouge, Louisiana 70804-9245. Please reference the State Project Number in your reply.

If you have any questions or require additional information, please contact Cyndi Bowman at 225.242.4510.

Sincerely,

Noel Ardoin

Environmental Engineer Administrator

Attachments

NA/clb

cc:

District Administrator

District Traffic Operations Engineer



DEPARTMENT OF TRANSPORTATION AND DEVELOPMENT

INTRADEPARTMENTAL CORRESPONDENCE

	REFERRED FOR ACTION				
	ANSWER FOR MY SIGNATURE				
	FOR FILE				
	FOR YOUR INFORMATION				
	FOR SIGNATURE				
	RETURN TO ME				
	PLEASE SEE ME				
	PLEASE TELEPHONE ME				
	FOR APPROVAL				
	PLEASE ADVISE ME				
BY	DATE				
BY	DATE				
DV	DATE				

January 15, 2013 (225) 389-2185

S. P. NO. H.002320

LA 3034: SULLIVAN ROAD (WAS – HOOPER)

CONTROL SECTION 255-30 LOGMILE: 0.000 – 0.942

CENTRAL

EAST BATON ROUGE PARISH

DISTRICT 61

MEMORANDUM

TO:

Noel Ardoin.

Environmental Engineer Administrator

FROM:

Cary McNamara, P.E.

Traffic Operations Engineer

SUBJECT:

Solicitation of Views

The captioned project should improve the safety and capacity, and decrease delays in the section of roadway. The widening project should be coordinated with the City of Central Master Plan (http://www.centralgov.com/CityClerk/MP.html). If J-turns are required the minimum width of a median is 14-ft.

This office has no objection to the widening project if appropriately designed.

Should further discussion of these comments be necessary, please contact me at (225) 389-2185 or via email: cary.mcnamara@la.gov.

REF: 17-13-35

RECOMMENDED FOR APPROVAL	DATE
RECOMMENDED FOR APPROVAL	DATE
RECOMMENDED FOR APPROVAL	DATE
APPROVED	DATE



BOBBY JINDAL GOVERNOR

STATE OF LOUISIANA DEPARTMENT OF TRANSPORTATION AND DEVELOPMENT

P.O. Box 94245



January 7, 2013

SHERRIH, LEBAS, P.E.

STATE PROJECT NO: H.002320 SULLIVAN ROAD (WAX – HOOPER) **ROUTE LA 3034** EAST BATON ROUGE PARISH

TO: Solicitation of Views Mailing List

SUBJECT: **SOLICITATION OF VIEWS**

Early in the planning stages of a transportation facility, views from federal, state, and local agencies, organizations, and individuals are solicited. The special expertise of these groups can assist DOTD with the early identification of possible adverse economic, social, or environmental effects or concerns. Your assistance in this regard will be appreciated.

Due to the earliness of this request for your views, very limited data concerning the proposed project exists. We have, however, attached a map showing the general location of the proposed project. along with a preliminary project description.

It is requested that you review the attached information and furnish us with your views and comments by February 8, 2013. Replies should be addressed to LA DOTD; Environmental Engineer Administrator; P.O. Box 94245; Baton Rouge, Louisiana 70804-9245. Please reference the State Project Number in your reply.

If you have any questions or require additional information, please contact Cyndi Bowman at 225.242.4510.

Sincerely,

Ky Noel Ardoin

Environmental Engineer Administrator

NV

Attachments

NA/clb

District Administrator cc:

District Traffic Operations Engineer



UNITED STATES ENVIRONMENTAL PROTECTION AGENCY

REGION 6 1445 ROSS AVENUE, SUITE 1200 DALLAS, TX 75202-2733

January 24, 2013

Ms. Noel A. Ardoin Environmental Engineer Administrator LA DOTD P.O. Box 94245 Baton Rouge, LA 70804-9245

Dear Ms. Ardoin:

We have received your January 7, 2013, letter requesting our evaluation of the potential environmental impacts which might result from the following project:

Widen LA 3034 (Sullivan Road) Central Woods Avenue to Hooper Road STP No. H.002320 East Baton Rouge Parish, Louisiana

The project, proposed for financial assistance through the Louisiana Department of Transportation and Development is located on the Southern Hills aquifer system which has been designated a sole source aquifer by the EPA. Based on the information provided for the project, we have determined that the project, as proposed, should not have an adverse effect on the quality of the ground water underlying the project site.

This approval of the proposed project does not relieve the applicant from adhering to other State and Federal requirements, which may apply. This approval is based solely upon the potential impact to the quality of ground water as it relates to the EPA's authority pursuant to Section 1424(e) of the Safe Drinking Water Act.

If you did not include the Parish/County; a legal description; project location and the latitude and longitude if available, please do so in future Sole Source Aquifer correspondence.

If you have any questions on this letter or the sole source aquifer program please contact me at (214) 665-7133.

Sincerely yours

Michael Bechdol, Coordinator

Sole Source Aquifer Program

Ground Water/UIC Section

cc: Jesse Means, LDEQ



STATE OF LOUISIANA DEPARTMENT OF TRANSPORTATION AND DEVELOPMENT



P.O. Box 94245

Baton Rouge, Louisiana 70804-9245

www.dotd.la.gov 225.242.4502

SHERRI H. LEBAS, P.E. SECRETARY

BOBBY JINDAL GOVERNOR RECEIVED

JAN 1 1 2013

FISH & WLDL. SERV LAFAYETTE, LA.

STATE PROJECT NO: H.002320 SULLIVAN ROAD (WAX – HOOPER)
ROUTE LA 3034
EAST BATON ROUGE PARISH

January 7/15201/3ct has been reviewed for effects to Federal trust resources under our jurisdiction and currently protected by the Endangered Species Act of 1973 (Act). The project, as proposed,

Will have no effect on those resources

() is not likely to adversely affect those resources.

This finding fulfills the requirements under Section 7(a)(2) of the Act.

Acting Supervisor Louisiana Field Office

U.S. Fish and Wildlife Service

TO: Solicitation of Views Mailing List

SUBJECT:

SOLICITATION OF VIEWS

Early in the planning stages of a transportation facility, views from federal, state, and local agencies, organizations, and individuals are solicited. The special expertise of these groups can assist DOTD with the early identification of possible adverse economic, social, or environmental effects or concerns. Your assistance in this regard will be appreciated.

Due to the earliness of this request for your views, very limited data concerning the proposed project exists. We have, however, attached a map showing the general location of the proposed project, along with a preliminary project description.

It is requested that you review the attached information and furnish us with your views and comments by **February 8, 2013**. Replies should be addressed to LA DOTD; Environmental Engineer Administrator; P.O. Box 94245; Baton Rouge, Louisiana 70804-9245. Please reference the State Project Number in your reply.

If you have any questions or require additional information, please contact Cyndi Bowman at 225.242.4510.

SITE MAY CONTAIN WETLANDS

Contact the U.S. Army Corps of Engineers for a jurisdictional determination.

District:

Telephone No. 50 4-86 Z-2274

Sincerely,

Noel Ardoin

Environmental Engineer Administrator

NV

Attachments

NA/clb

cc:

District Administrator

District Traffic Operations Engineer

Office of the Planning Commission



City of Baton Rouge and Parish of East Baton Rouge Post Office Box 1471, Baton Rouge, Louisiana 70821

1100 Laurel Street, Suite 104, Baton Rouge, LA 70802 Phone (225) 389-3144 Fax (225) 389-5342 Troy L. Bunch, FASLA Planning Director

January 29, 2013

Ms. Noel A. Ardoin, Environmental Engineer Administrator State of Louisiana Department of Transportation and Development P.O. Box 94245 Baton Rouge, LA 70804-9245

Dear Ms. Ardoin:

This letter relates to the request for a Solicitation of Views (State Project Number H.002320) for the Sullivan Road project.

The City of Central is not included in FUTUREBR, the Comprehensive Land Use and Development Plan for the City of Baton Rouge – Parish of East Baton Rouge. Therefore, we have no comments regarding State Project Number H.002320.

Please contact our office if you have questions regarding this subject.

.Sincerely,

Troy L. Bunch, FASLA

Planning Director

TLB/SLM/omh

c: Ellen A. Miller, Assistant Planning Director

Ryan Holcomb, Planning Project Coordinator

C. Lael Holton, Manager, Advance Planning and Research



BOBBY JINDALGOVERNOR

State of Louisiana department of natural resources Office of Conservation

STEPHEN CHUSTZ INTERIM SECRETARY

JAMES H. WELSH
COMMISSIONER OF CONSERVATION

January 31, 2013 -

TO: Ms. Noel Ardoin

Environmental Engineer Administrator

LADOTD

P. O. Box 94245

Baton Rouge, Louisiana 70804-9245

RE: SOLICITATION OF VIEWS

STATE PROJECT NO. H.002320

SULLIVAN ROAD (WAX - HOOPER)

ROUTE LA 3034

EAST BATON ROUGE PARISH

Dear Ms. Ardoin:

In response to your letter dated January 7, 2013, concerning the referenced matter, please be advised that the Office of Conservation collects and maintains many types of information regarding oil and gas exploration, production, distribution, and other data relative to the petroleum industry as well as related and non-related injection well information, surface mining and ground water information and other natural resource related data. Most information concerning oil, gas and injection wells for any given area of the state, including the subject area of your letter can be obtained through records search via the SONRIS data access application available at:

http://www.dnr.louisiana.gov

A review of our computer records for the referenced project area indicates no oil, gas or injection wells located within or adjacent to the project area. However, the DNR water well database indicates the possibility that there are registered water wells in the vicinity of the area. Additionally, unregistered water wells may be located in the area.

SPN. H.002320 Page Two

The Office of Conservation maintains records of all activities within its jurisdiction in paper, microfilm or electronic format. These records may be accessed during normal business hours, Monday through Friday, except on State holidays or emergencies that require the Office to be closed. Please call 225-342-5540 for specific contact information or for directions to the Office of Conservation, located in the LaSalle Building, 617 North Third Street, Baton Rouge, Louisiana. For pipelines and other underground hazards, please contact Louisiana One Call at 1-800-272-3020 prior to commencing operations. Should you need to direct your inquiry to any of our Divisions, you may use the following contact information:

Division	Contact	Phone No.	E-mail Address
Engineering	Jeff Wells	225-342-5638	jeff.wells@la.gov
Pipeline	Steven Giambrone	225-342-2989	steven.giambrone@la.gov
Injection & Mining	Laurence Bland	225-342-5515	laurence.bland@la.gov
Geological	Mike Kline	225-342-3335	mike.kline@la.gov
Environmental	Gary Snellgrove	225-342-7222	gary.snellgrove@la.gov

If you have difficulty in accessing the data via the referenced website because of computer related issues, you may obtain assistance from our technical support section by selecting Help on the SONRIS tool bar and submitting an email describing your problems and including a telephone number where you may be reached.

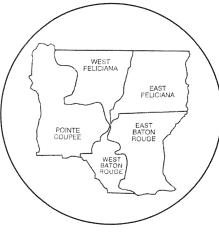
Sincerely,

James H. Welsh

Commissioner of Conservation

JHW:MBK





Conservation District

3535 S. Sherwood Forest Blvd., Suite 137 Baton Rouge, Louisiana 70816-2255 Telephone (225) 293-7370

January 22, 2013

LA DOTD

Environmental Engineer Administrator P.O. Box 94245 Baton Rouge, LA 70804-9245

> Re: State Project No. H.002320 Sullivan Road (Wax – Hooper) Route LA 3034 East Baton Rouge Parish

Dear Sir:

Concerning the referenced project, we anticipate no detrimental effects on the groundwater resources resulting from the project.

Sincerely,

Anthony J. Duplechin



BOBBY JINDAL GOVERNOR

State of Louisiana DEPARTMENT OF WILDLIFE AND FISHERIES OFFICE OF WILDLIFE

ROBERT J. BARHAM
SECRETARY
JIMMY L. ANTHONY
ASSISTANT SECRETARY

Date

January 10, 2013

Name

Noel Ardoin

Company

LA DOTD

Street Address

P. O. Box 94245

City, State, Zip

Baton Rouge, LA 70804

Project

State Project No.: H.002320

Sullivan Rd (Wax-Hooper) Route LA 3034

Project ID

52013

Invoice Number

13011014

Personnel of the Habitat Section of the Coastal & Nongame Resources Division have reviewed the preliminary data for the captioned project. After careful review of our database, no impacts to rare, threatened, or endangered species or critical habitats are anticipated for the proposed project. No state or federal parks, wildlife refuges, scenic streams, or wildlife management areas are known at the specified site within Louisiana's boundaries.

The Louisiana Natural Heritage Program (LNHP) has compiled data on rare, endangered, or otherwise significant plant and animal species, plant communities, and other natural features throughout the state of Louisiana. Heritage reports summarize the existing information known at the time of the request regarding the location in question. The quantity and quality of data collected by the LNHP are dependent on the research and observations of many individuals. In most cases, this information is not the result of comprehensive or site-specific field surveys; many natural areas in Louisiana have not been surveyed. This report does not address the occurrence of wetlands at the site in question. Heritage reports should not be considered final statements on the biological elements or areas being considered, nor should they be substituted for onsite surveys required for environmental assessments. LNHP requires that this office be acknowledged in all reports as the source of all data provided here. If at any time Heritage tracked species are encountered within the project area, please contact the LNHP Data Manager at 225-765-2643. If you have any questions, or need additional information, please call 225-765-2357.

Sincerely,

fer

Amity Bass, Coordinator Natural Heritage Program

Ca an Mich



BOBBY JINDAL GOVERNOR

State of Houisiana DEPARTMENT OF WILDLIFE AND FISHERIES OFFICE OF WILDLIFE

ROBERT J. BARHAM SECRETARY JIMMY L. ANTHONY ASSISTANT SECRETARY

INVOICE

RETAIN THIS COPY FOR YOUR RECORDS

Date January 10, 2013

Invoice Number 13011014

Project State Project No.: H.002320

Sullivan Rd (Wax-Hooper)

Route LA 3034

Name Noel Ardoin

Company LA DOTD

Street Address P. O. Box 94245

City, State, Zip Baton Rouge, LA 70804

Number of Quads Reviewed 1

Total Due \$0.00

Payment should be made to "Louisiana Department of Wildlife & Fisheries" within 30 days of the date of this invoice. Please include the invoice number on your check and return a copy of this invoice with your remittance to the following address:

Louisiana Department of Wildlife & Fisheries

Attn: Jennifer Riddle

P.O. Box 80399

Baton Rouge, LA 70898-0399

Should you have any questions regarding this invoice, for review of the Louisiana Natural Heritage database for information on known sensitive elements at a charge of \$30.00 per quad reviewed, please contact LNHP at (225) 765-2357.



BOBBY JINDAL GOVERNOR

State of Louisiana DEPARTMENT OF WILDLIFE AND FISHERIES OFFICE OF WILDLIFE

ROBERT J. BARHAM SECRETARY JIMMY L. ANTHONY ASSISTANT SECRETARY

INVOICE

RETURN THIS COPY OF INVOICE WITH PAYMENT

Date January 10, 2013

Invoice Number 13011014

Project State Project No.: H.002320

Sullivan Rd (Wax-Hooper)

Route LA 3034

Name Noel Ardoin

Company LA DOTD

Street Address P. O. Box 94245

City, State, Zip Baton Rouge, LA 70804

Number of Quads Reviewed 1

Total Due \$0.00

Payment should be made to "Louisiana Department of Wildlife & Fisheries" within 30 days of the date of this invoice. Please include the invoice number on your check and return a copy of this invoice with your remittance to the following address:

Louisiana Department of Wildlife & Fisheries

Attn: Jennifer Riddle

P.O. Box 80399

Baton Rouge, LA 70898-0399

Should you have any questions regarding this invoice, for review of the Louisiana Natural Heritage database for information on known sensitive elements at a charge of \$30.00 per quad reviewed, please contact LNHP at (225) 765-2357.



STATE OF LOUISIANA DEPARTMENT OF TRANSPORTATION AND DEVELOPMENT

P.O. Box 94245

Baton Rouge, Louisiana 70804-9245 www.dotd.la.gov 225-379-3005

SHERRI H. LEBAS, P.E. SECRETARY

January 10, 2013

STATE PROJECT NO.: H.002320

F.A.P.: H.002320

NAME: SULLIVAN ROAD (WAX-HOOPER)

ROUTE: LA 42

PARISH: EAST BATON ROUGE

Ms. Noel Ardoin Environmental Engineer Administrator LADOTD P.O. Box 94245 Baton Rouge, LA 70804-9245

Subject: Solicitation of Views

Dear Ms. Ardoin:

Enclosed is a copy of the Flood Insurance Rate Map (FIRM) for East Baton Rouge Parish, which includes the City of Central, indicating the proposed project.

During and after the project, consideration must be given for the occurrence of a base flood inundation. At this time, consideration should also be given to the responsibility for clearing debris and keeping the area cleared so as not to interfere with its function.

In order to assure compliance with the City of Central for the National Flood Insurance Program (NFIP), and so that appropriate permits are obtained, please contact the following floodplain administrator: Mr. Dan Leone, 6703 Sullivan Road, Central, LA 70739 and telephone no. 225-262-5000.

We thank you for the opportunity to comment on this project. If you need additional information, please contact our office, (225) 379-3005.

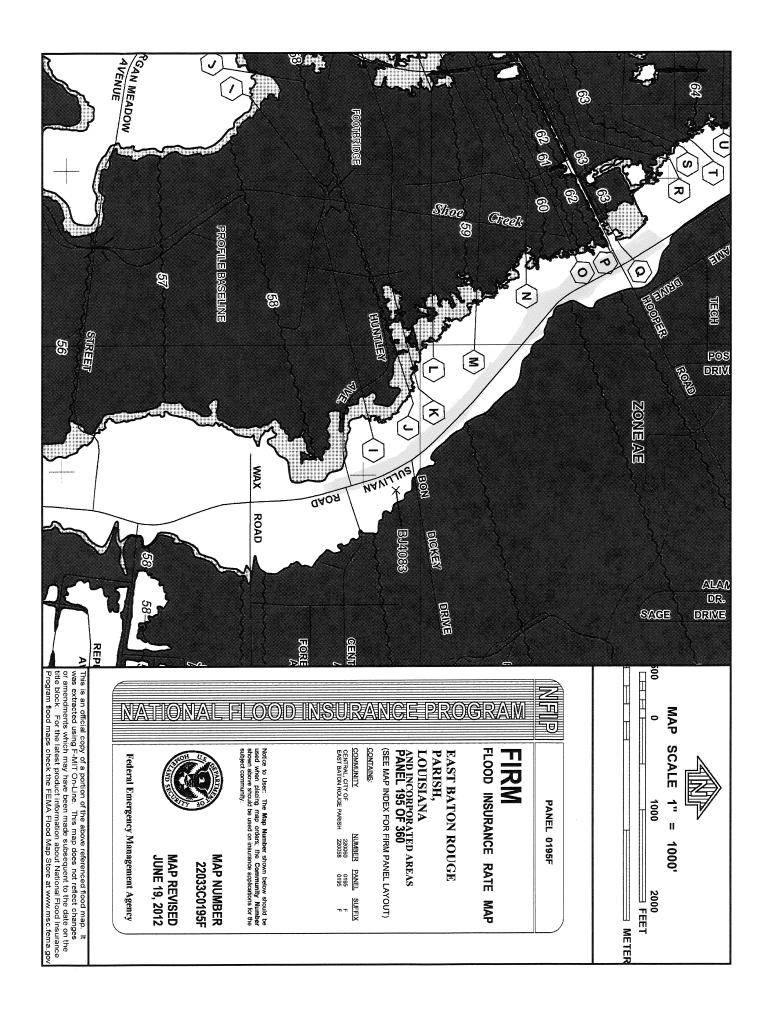
Sincerely,

Śusan Veillon, CFM

Floodplain Management Program Coordinator

man Veillon

pc: Mr. Dan Leone



U.S. Department of Homeland Security FEMA Region 6 800 N. Loop 288 Denton, TX 76209-3698



Region VI Federal Insurance and Mitigation Administration

Public Notice Review

Re: Sullivan Road (Wax-Hooper)

Project #H.002320

East Baton Rouge Parish

We offer the following comments:

Please contact Jim Ferguson, the Ascension Parish, Floodplain Administrator (phone number 225-389-3196) for Floodplain Development Permit requirements.

Reviewer: Tamara Hansen Date: 1/16/2012

If further information is required, please write to the address above or call (940) 383-7322.

November 7, 2013 Solicitiation of Views



Environmental Section

P.O. Box 94245 | Baton Rouge, LA 70804-9245 phone: 225-242-4502 | fax: 225-242-4500

Bobby Jindal, Governor **Sherri H. LeBas,** P.E., Secretary

November 7, 2013

STATE PROJECT NO: H.002320

FAP NO: H002320

NAME: SULLIVAN ROAD (WAX – HOOPER)

ROUTE: LA 3034

PARISH: EAST BATON ROUGE

TO: SOLICIATION OF VIEWS

SUBJECT: RE-SOLICITATION OF VIEWS

A Solicitation of Views letter and project description was sent out for the above-captioned project on January 7, 2013. The project, originally planned with state funds only, is now proposing to use state and federal funds; therefore we are resubmitting the Solicitation of Views letter along with the preliminary project description and map. In the planning stages of a transportation facility, views from federal, state, and local agencies, organizations, and individuals are solicited. The special expertise of these groups can assist the Louisiana Department of Transportation and Development (LADOTD) with the early identification of possible adverse economic, social, or environmental effects or concerns. Your assistance in this regard will be appreciated.

It is requested that you review the attached information and furnish us with your views and comments by **December 7, 2013**. Replies should be addressed to LADOTD; Section 28; Environmental Engineer Administrator; P.O. Box 94245; Baton Rouge, Louisiana 70804-9245. Please reference the State Project Number in your reply.

If you have any questions or require additional information, please contact Stacie Palmer at (225) 242-4517.

Sincerely,

Kw Noel Ardoin

Environmental Engineer Administrator

Attachments

NA/sp

cc:

District Administrator

District Traffic Operations Engineer

PRELIMINARY PROJECT DESCRIPTION

STATE PROJECT NO: H.002320 FAP NO: H002320 SULLIVAN ROAD (WAX – HOOPER) ROUTE LA 3034 EAST BATON ROUGE PARISH

The Louisiana Department of Transportation and Development (LADOTD) using federal funds, is proposing to widen LA 3034 (Sullivan Road) from Central Woods Avenue to just past Hooper Road in East Baton Rouge Parish. The proposed project begins on Sullivan Road just north of Wax Road (Lat. 30.543958, Long. -91.028835 DD) and proceeds northwest to the intersection of Hooper Road (Lat. 30.555376, Long. -91.037629 DD). The proposed project is located in Sections 5 & 68 of Township 06S Range 02E.

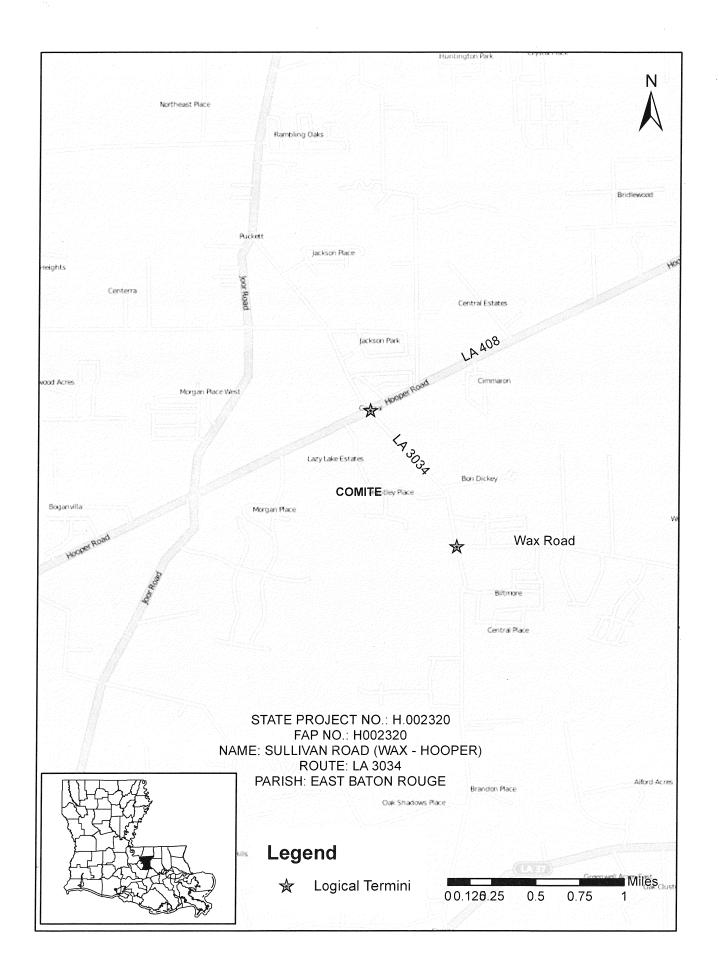
The preliminary purpose and need for the project is to reduce traffic congestion along Sullivan Road and improve safety.

LA 3034 (Sullivan Road) would remain open, and through and local traffic will be maintained at all times. Overall project length would be approximately 1.16 miles. Average Daily Traffic values for LA 3034 are 26,775 vehicles per day for 2012 and are projected to be 37,869 for 2032. LA 3034 is classified as an urban arterial collector (UA-2). Additional right-of-way would be required. Relocations are anticipated.

The existing roadway consists of two 10-foot wide lanes with shoulders, open ditches, and no median. The proposed widening project would be constructed to the east and west of the existing center line of the roadway. The new roadway would have a 106-foot clear roadway consisting of four 12-foot travel lanes; a 10-foot wide (maximum) raised median with J-turns; and a 24-foot clear zone consisting of 8-foot shoulders (including 6-foot sidewalks) and a 16-foot clear area on each side of the roadway. The new roadway would be constructed with concrete curbs, gutter drains, and a subsurface drainage system (gravity drainage collection system). Intersection improvements to LA 408 (Hooper Road) are also proposed to approximately 750 feet west of the Sullivan Road intersection, which includes widening to accommodate turn lanes. In addition to the subsurface drainage system, a gravity sanitary sewer and wastewater pump station, is planned. All sewer work is to be funded by the city.

The logical termini of the proposed project is LA 3034 (Sullivan Road) at Wax Road and LA 3034 (Sullivan Road) at LA 408 (Hooper Road). As part of the Environmental Assessment, LADOTD will include an environmental inventory of Sullivan Road from Joor Road to Hooper Road in order to identify any sensitive areas along this corridor. In addition, the Environmental Assessment will as include information on future City/Parish plans for the area including possible widening Sullivan Road from Hooper Road to Joor Road.

It is anticipated that this project would be environmentally processed as an Environmental Assessment.



US House of Representatives

U.S. House of Representatives (District 1) Honorable Steve Scalise 110 Veterans Blvd, Ste. 500 Metairie, LA 70005

U.S. House of Representatives (District 2) Honorable Richmond Cedric 2021 Lakeshore Dr. Suite 309 New Orleans, LA 70122

U.S. House of Representatives (District 3) Honorable Charles Boustany, Jr., MD 800 Lafayette St., Ste. 1400 Lafayette, LA 70501

U.S. House of Representatives (District 4) Honorable John Fleming, MD 6425 Youree Dr. Suite 350 Shreveport, LA 71105

U.S. House of Representatives (District 5) Honorable Rodney Alexander 1900 Stubbs Ave, Ste. B Monroe, LA 71201

U.S. House of Representatives (District 6) Honorable Bill Cassidy, MD 5555 Hilton Ave Suite 100 Baton Rouge, LA 70808

US Senate

United States Senate Senator David Vitter 2800 Veterans Memorial Blvd Suite 201 Metairie, LA 70002

United States Senate Senator Mary Landrieu Hale Boggs Federal Building 500 Poydras St. Rm. 1005 New Orleans, LA 70130

Dept of Agriculture and Forestry

Department of Agriculture and Forestry Office of Soil/Water Conservation P.O. Box 3554 Baton Rouge, LA 70821

Department of Agriculture and Forestry Office of Forestry P.O. Box 1628 Baton Rouge, LA 70821

Coalition to Restore Coastal LA

Coalition to Restore Coastal Louisiana Steven Peyronnin, Executive Director 6160 Perkins Rd. Suite 225 Baton Rouge, LA 70808

Coast Guard

8th Coast Guard District District Commander Hale Boggs Federal Building 500 Poydras St. New Orleans, LA 70130

<u>Dept of Culture Recreation</u> and Tourism

Department of Culture Recreation & Tourism Division of Archaeology P.O. Box 44247 Capitol Annex 3rd Baton Rouge, LA 70804

Department of Culture Recreation & Tourism Office of State Parks P.O. Box 44426 Baton Rouge, LA 70804

Division of Administration

Division of Administration State Land Office P.O. Box 44124 Baton Rouge, LA 70804

Division of Administration State Planning Office P.O. Box 94095 Baton Rouge, LA 70804

<u>Dept of Economic</u> Development

Department of Economic Development Office of Business Development P.O. Box 94185 Baton Rouge, LA 70804

Environmental Protection Agency

Environmental Protection Agency Source Water Protection (6WQ-S) 1445 Ross Ave Dallas, TX 75202-2733

Environmental Protection Agency Federal Activities BR (6E-F) 1445 Ross Ave Dallas, TX 75202-2733

Dept of Environmental Quality

Would like emailed version LA Department of Environmental Quality Office of the Secretary P.O. Box 4301 Baton Rouge, LA 70821

Federal Transit Administration

Federal Transit Administration Region 6 819 Taylor St. Rm. 8A36 Fort Worth, TX 76102

FEMA

FEMA Region VI 800 North Loop 288 Denton, TX 76209

LA Forestry

Louisiana Forestry Association Executive Director P.O. Box 5067 Alexandria, LA 71301

LA Good Roads

Louisiana Good Roads Association P.O. Box 3713 Baton Rouge, LA 70821

Dept of Health and Hospitals

Department of Health and Hospitals Tenney Sibley, Chief Sanitarian 628 N. 4th St. Baton Rouge, LA 70802

Department of Health and Hospitals Division of Environmental Health ATTN: Steven Davis, P.E. P.O. Box 4489 Baton Rouge, LA 70821

Indian Tribe Offices

Office of Indian Affairs Director P.O. Box 94095 Baton Rouge, LA 70804

Inter-Tribal Council of Louisiana, INC Director 991 Grand Cailou Rd Houma, LA 70363

Coushatta Tribe of Louisiana P.O. Box 818 Elton, LA 70532

State Mailing List: Last Updated July 29, 2013

Jena Band of Choctaw Indians P.O. Box 14 Jena, LA 71342

Mississippi Band of Choctaw Indians 101 Industrial Rd Choctaw, MS 39350

Tunica-Biloxi Tribe of Louisiana P.O. Box 1589 Marksville, LA 71351

Dept of Interior

U.S. Geological Survey 3535 S. Sherwood Forest Suite 120 Baton Rouge, LA 70806

U.S. National Park Service Southeast Region 100 Alabama St., SW 1924 Building Atlanta, GA 30303

LSU

Louisiana State University Sea Grant Legal Advisory Service James G Wilkins 227B Sea Grant Building Baton Rouge, LA 70803

Natural Resources Service

Natural Resources Conservation Service Kevin D. Norton 3737 Government St. Alexandria, LA 71302

Dept of Public Safety

Department of Public Safety Highway Safety Commission P.O. Box 66336 Baton Rouge, LA 70896

Wildlife & Fisheries

Department of Wildlife & Fisheries Louisiana Natural Heritage Program P.O. Box 98000 Baton Rouge, LA 70898

Intradepartmental

Floodplain Management Program Susan Veillon → District 64

Online SOV's

- Department of Environmental Quality
 Linda.hardy@la.gov
- Seminole Nation of OK
 harjo.n@sno-nsn.gov
- US Fish and Wildlife Service--www.fws.gov/lafayette

E B R Parish Mailing List ***Updated 01/07/2013***

The State Senate (District 6) Senator Mack "Bodi" White 808 O'Neal Ln. Baton Rouge, LA 70816

The State Senate (District 13) Senator Dale Erdey P.O. Box 908 Livingston, LA 70754

The State Senate (District 14) Senator Yvonne Dorsey-Colomb 1520 Thomas H. Delpit Ste. 226 Baton Rouge, LA 70802

The State Senate (District 15) Senator Sharon Weston Broome P.O. Box 52783 Baton Rouge, LA 70892-2783

The State Senate (District 16) Senator Dan Claitor 7520 Perkins Rd, Suite 160 Baton Rouge, LA 70808

The State Senate (District 17) Senator Rick Ward P.O. Box 94183 Baton Rouge, LA 70804

LA House of Representatives (District 29) Representative Regina Ashford Barrow 4811 Harding Blvd. Baton Rouge, LA 70811

LA House of Representatives (District 61) Honorable Alfred C Williams 701 S. Acadian Thwy Baton Rouge, LA 70806

LA House of Representatives (District 62) Representative Kenneth E Havard P.O. Box 217 Jackson, LA 70748 LA House of Representatives(District 63) Representative Dalton Honre 8776 Scenic Highway Baton Rouge, LA 70807

LA House of Representatives (District 64) Representative Valarie Hodges 35055 La Hwy 16, Suite 2a Denham Springs, LA 70706

LA House of Representatives (District 65) Representative Clifton "Clif" R. Richardson P.O. Box 78280 Baton Rouge, LA 70837

LA House of Representatives (District 66) Representative Hunter Greene 8708 Jefferson Hwy., Ste. B Baton Rouge, LA 70809

LA House of Representatives (District 67) Representative Patricia Haynes Smith 251 Florida St. Ste. 300 Baton Rouge, LA 70801

LA House of Representatives (District 68) Representative Stephen F. Carter 3115 Old Forge Baton Rouge, LA 70808

LA House of Representatives (District 69) Representative Erich Edward Ponti 7341 Jefferson Hwy, Suite J Baton Rouge, LA 70806

LA House of Representatives(District 70) Representative Franklin J. Foil 320 Somerulos St. Baton Rouge, LA 70802

LA House of Representatives (District 101) Representative Edward C. "Ted" James II 3552 Monterrey Blvd. Baton Rouge, LA 70814

Mayor City of Baton Rouge P.O. Box 1471 Baton Rouge, LA 70821 Chamber Of Commerce Baton Rouge Area 564 Laurel Street Baton Rouge, LA 70801

East Baton Rouge Parish School Board P.O. Box 2950 Baton Rouge, LA 70821

Baton Rouge Police Dept. P.O. Box 2406 Baton Rouge, LA 70821

EBR City Planning Commission Planning Director P.O. Box 1471 Baton Rouge, LA 70821

Capital Area Groundwater Conservation Commission 3535 S. Sherwood Forest Blvd. #137 Baton Rouge, LA 70816

Greater Baton Rouge Port Comm. P.O. Box 380 Port Allen, LA 70767-0380

Capital Region Planning Comm 333 N. 19th St. P.O. Box 3355 Baton Rouge, LA 70821

Greater Gonzales Chamber of Commerce P.O. Box 1204 Gonzales, LA 70707-1204

Capital Soil & Water Conservation Dist. Of LA 2191A Tower Street Denham Springs, LA 70726

Louisiana State Police Troop A 17801 Highland Road Baton Rouge, LA 70810

Dept. of Emergency Management Emergency Operations Center P.O. Box 1471 Baton Rouge, LA 70821 E. B. R. Parish Sheriff P.O. Box 2406 Baton Rouge, LA 70821

St. Francisville Planning Commission P.O. Box 400 St. Francisville, LA 70775

EBR Metro Parish Council P.O. Box 1471 Baton Rouge, LA 70821

Ms. Karen Oberlies Dept Of The Army – Tech Support P.O. Box 60267 New Orleans, LA 70538

Executive Director Capitol Transportation Corp. 2250 Florida Boulevard Baton Rouge, LA 70802

Amite River Basin Commission 3535 South Sherwood Forest Blvd, Ste. 135 Baton Rouge, LA 70816

EBR Parish City Government P.O. Box 1471 Baton Rouge, LA 70821

Baton Rouge Bicycle Club P.O. Box 253 Baton Rouge, LA 70821

Baton Rouge Green Association 448 N 11th Street Baton Rouge, LA 70802-4607

Chitimacha Tribe 155 Chitimacha Loop Road Charenton, LA 70523

Alabama Coushatta Tribe of TX 575 State Park Rd. 56 Livingston, TX 77351

Choctaw Nation of Oklahoma Ian Thompson Phd, Rpa P.O. Box 1210 Durant, OK 74702-1210 Seminole Nation of Oklahoma Historic Preservation Officer P.O. Box 1498 Wewoka, OK 74884

Seminole Tribe of Florida THPO 30290 Josie Billie Hwy PMB 1004 Clewiston, FL 33440



BOBBY JINDAL GOVERNOR

State of Louisiana DEPARTMENT OF WILDLIFE AND FISHERIES OFFICE OF WILDLIFE

ROBERT J. BARHAM SECRETARY JIMMY L. ANTHONY ASSISTANT SECRETARY

INVOICE

RETAIN THIS COPY FOR YOUR RECORDS

Date November 5, 2013

Invoice Number 13111501

Project State Project No. H.002320

Sullivan Road (Wax-Cooper)

Name Noel Ardoin

Company LA DOTD

Street Address P.O. Box 94245

City, State, Zip Baton Rouge, La 70804-9245

Number of Quads Reviewed 1

Total Due \$0.00

Payment should be made to "Louisiana Department of Wildlife & Fisheries" within 30 days of the date of this invoice. Please include the invoice number on your check and return a copy of this invoice with your remittance to the following address:

Louisiana Department of Wildlife & Fisheries Attn: Jennifer Riddle P.O. Box 80399

Baton Rouge, LA 70898-0399

Should you have any questions regarding this invoice, for review of the Louisiana Natural Heritage database for information on known sensitive elements at a charge of \$30.00 per quad reviewed, please contact LNHP at (225) 765-2357.



BOBBY JINDAL

State of Louisiana DEPARTMENT OF WILDLIFE AND FISHERIES OFFICE OF WILDLIFE

ROBERT J. BARHAM SECRETARY JIMMY L. ANTHONY ASSISTANT SECRETARY

Date

November 5, 2013

Name

Noel Ardoin

Company

LA DOTD

Street Address

P.O. Box 94245

City, State, Zip

Baton Rouge, La 70804-9245

Project

State Project No. H.002320

Sullivan Road (Wax-Cooper)

Project ID

4072013

Invoice Number

13111501

Personnel of the Habitat Section of the Coastal & Nongame Resources Division have reviewed the preliminary data for the captioned project. After careful review of our database, no impacts to rare, threatened, or endangered species or critical habitats are anticipated for the proposed project. No state or federal parks, wildlife refuges, scenic streams, or wildlife management areas are known at the specified site within Louisiana's boundaries.

The Louisiana Natural Heritage Program (LNHP) has compiled data on rare, endangered, or otherwise significant plant and animal species, plant communities, and other natural features throughout the state of Louisiana. Heritage reports summarize the existing information known at the time of the request regarding the location in question. The quantity and quality of data collected by the LNHP are dependent on the research and observations of many individuals. In most cases, this information is not the result of comprehensive or site-specific field surveys; many natural areas in Louisiana have not been surveyed. This report does not address the occurrence of wetlands at the site in question. Heritage reports should not be considered final statements on the biological elements or areas being considered, nor should they be substituted for onsite surveys required for environmental assessments. LNHP requires that this office be acknowledged in all reports as the source of all data provided here. If at any time Heritage tracked species are encountered within the project area, please contact the LNHP Data Manager at 225-765-2643. If you have any questions, or need additional information, please call 225-765-2357.

Sincerely,

Amity Bass, Coordinator Natural Heritage Program

Carelm Much

MACK "BODI" WHITE STATE SENATOR DISTRICT 6 808 O'Neal Lane Baton Rouge, LA 70816 (225) 272-1324 (855) 532-9796 Fax: (225) 272-1382

whitem@legis.la.gov



COMMITTEES Commerce Education Finance Judiciary C

November 13, 2013

LADOTD: Section 28 P.O. Box 94245 Baton Rouge, LA 70804

Project No: H.002320

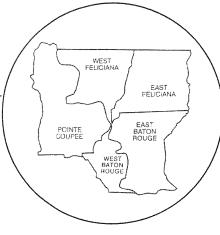
The above mentioned project is a 1.16 mile stretch of LA 3034 in my Senatorial District 6. Currently most work days in rush hour traffic this stretch of Sullivan Road is congested and moving slow. This project will improve the citizens quality of life and improve safety. Any sewer concerns will be offset with sewer collection from homes and businesses in the affected area being routed to City sewer lines instead of open ditch which is currently the standard.

As a Legislator for the area effected, I must represent my constituents who elected me. The general opinion from the residents I have talked with is this project will greatly improve traffic flow on Sullivan Road(LA 3034) and greatly enhance travel time in the area. This project has my full support. Thank you for your time and consideration. Don't hesitate to contact me with any questions.

Mack "Bodi" White

State Senator, District 6





Conservation District

3535 S. Sherwood Forest Blvd., Suite 137 Baton Rouge, Louisiana 70816-2255 Telephone (225) 293-7370

November 14, 2013

LA DOTD

Environmental Engineer Administrator P.O. Box 94245 Baton Rouge, LA 70804-9245

Re: State Project No. H.002320

Federal Aid Project No. H002320 Name: Sullivan Road (Wax-Hooper)

Route: LA3034

Parish: East Baton Rouge

Dear Sir:

Concerning the referenced project, please be aware that there are several monitor wells located at a gas station on the southwest corner of the intersection of Sullivan Road and Joor.

Sincerely,

Anthony J. Duplechin

Director



Office of Public Works and Water Resources PO Box 94245 | Baton Rouge, LA 70804-9245 ph: 225-379-3005 | fx: 225-379-3002

Bobby Jindal, Governor **Sherri H. LeBas**, P.E., Secretary

November 18, 2013

STATE PROJECT NO.: H.002320

F.A.P.: H.002320

NAME: SULLIVAN ROAD (WAX-HOOPER)

ROUTE: LA 3034

PARISH: EAST BATON ROUGE

Ms. Noel Ardoin Environmental Engineer Administrator LADOTD P.O. Box 94245 Baton Rouge, LA 70804-9245

Subject: Solicitation of Views

Dear Ms. Ardoin:

Enclosed is a copy of the Flood Insurance Rate Map (FIRM) for East Baton Rouge Parish, which includes the City of Central, indicating the proposed project.

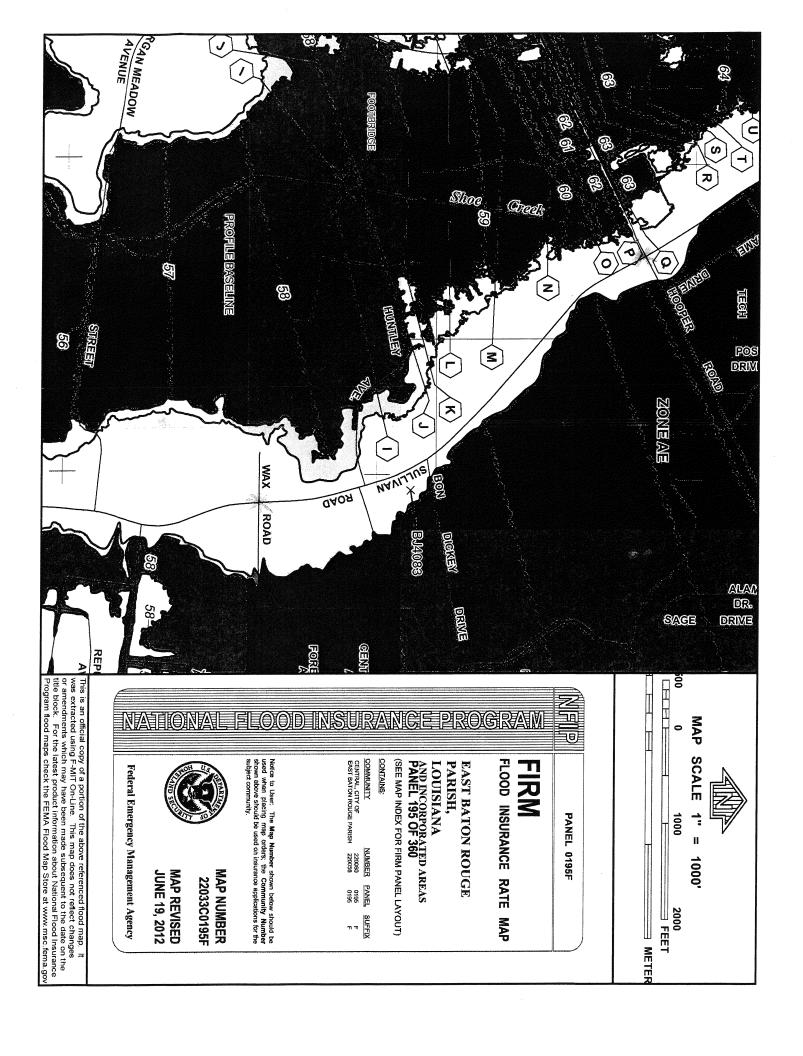
During and after the project, consideration must be given for the occurrence of a base flood inundation. At this time, consideration should also be given to the responsibility for clearing debris and keeping the area cleared so as not to interfere with its function.

In order to assure compliance with the City of Central for the National Flood Insurance Program (NFIP), and so that appropriate permits are obtained, please contact the following floodplain administrator: Mr. Dan-Leone, 6703 Sullivan Road, Central, LA 70739 and telephone no. 225-262-5000.

We thank you for the opportunity to comment on this project. If you need additional information, please contact our office, (225) 379-3005.

Program Coordinator

pc: Mr. Dan Leone



United States Department of Agriculture



Natural Resources Conservation Service 3737 Government Street Alexandria, LA 71302

(318) 473-7751 Fax: (318) 473-7626

November 18, 2013

LADOTD Section 28 Environmental Engineer Administrator P.O. Box 94245 Baton Rouge, Louisiana 70804-9245

RE: State Project No. H.002320 - East Baton Rouge Parish - Sullivan Road SOV

Dear Mr. Ardoin:

I have reviewed the above referenced project for potential requirements of the Farmland Protection Policy Act (FPPA) and potential impact to Natural Resources Conservation Service projects in the immediate vicinity.

Projects are subject to FPPA requirements if they may irreversibly convert farmland (directly or indirectly) to nonagricultural use and are completed by a federal agency or with assistance from a federal agency. For the purpose of FPPA, farmland includes prime farmland, unique farmland, and land of statewide or local importance. Farmland subject to FPPA requirements can be forest land, pastureland, cropland, or other land, but not water or urban built-up land.

The project map and narrative submitted with your request indicates that the proposed construction areas are within urban areas and therefore are exempt from the rules and regulations of the Farmland Protection Policy Act (FPPA)—Subtitle I of Title XV, Section 1539-1549. Furthermore, we do not predict impacts to NRCS work in the vicinity.

For specific information about the soils found in the project area, please visit our Web Soil Survey at the following location: http://websoilsurvey.nrcs.usda.gov/

Please direct all future correspondence to me at the address shown above.

Respectfully,

Sarah Haymaker acting from

State Conservationist

Pale Frdey State Senator District No. 13

P. O. Box 908 Livingston, LA 70754 Phone: (225) 686-2881 Fax: (225) 686-7353

Senate State of Louisana

Committees:

Revenue & Fiscal Affairs, Vice Chairman
Environmental Quality
Health & Welfare
Transportation, Highways, & Public Works
Select Committee on Vocational &
Technical Education, Vice Chairman
Joint Legislative Committee on Capital Outlay

November 15, 2013

Noel Ardoin Environmental Engineer Administrator LADOTD P.O. Box 94245 Baton Rouge, LA 70804-9245

Re:

Solicitation of Views

State Project No: H002320 Sullivan Road (Wax - Hooper)

Dear Mr. Ardoin,

As state Senator representing the City of Central community since 2008, I have seen the tremendous growth and economic development opportunities abound for Central. The LA 3034 (Sullivan Road) corridor is in the heart of Central's economic development, which has created growing pains on the area's highway infrastructure. Sullivan road and the potential growth for the area is very optimistic.

I fully support the need for widening Sullivan Road between Wax Road and Hooper Road to mitigate the traffic congestion in this area of Central. Given the aforemention reasons for expanding Sullivan Road, this project is worthy of all considerations for completion.

Sincerely,

Dale Erdey

State Senator, District 13



LOUISIANA DEPARTMENT OF AGRICULTURE & FORESTRY MIKE STRAIN DVM





Nov. 16, 2013

Agricultural & Environmental Sciences

P.O. Box 3596 Baton Rouge, LA 70821

(225) 925-3770 Fax: 925-3760

LADOTD; Section 28

Environmental Engineer Administrator

P.O. Box 94245

Baton Rouge, LA 70804-9245

Agro-Consumer Services P.O. Box 3098

Baton Rouge, LA 70821 (225) 922-1341 Fax: 923-4877

Animal Health & Food Safety

P.O. Box 1951 Baton Rouge, LA 70821 (225) 925-3962

Fax: 925-4103

Forestry P.O. Box 1628

Baton Rouge, LA 70821 (225) 925-4500

Fax: 922-1356

Management & Finance

P.O. Box 3481 Baton Rouge, LA 70821 (225) 922-1255 Fax: 925-6012

Soil & Water Conservation P.O. Box 3554

Baton Rouge, LA 70821 (225) 922-1269 Fax: 922-2577

Solicitation of Views RE:

State Project No.: H.002320

FAP No: H002320

Name: Sullivan Road (Wax - Hooper)

RouteL LA 3034

Parish: East Baton Rouge

To Whom it May Concern:

This office has no comment or objection to this project.

Sincerely,

Bradley E. Spicer

Assistant Commissioner

Louisiana Depart of Ag & Forestry Office of Soil & Water Conservation

BES:ah



Jena Band of Choctaw Indians

P. O. Box 14 • Jena, Louisiana 71342-0014 • Phone: 318-992-2717 • Fax: 318-992-8244

November 21, 2013

RECEIVED

NOV 25

DOTD
Environmental Section
P. O. Box 94245
Baton Rouge, Louisiana 70804

RE:

State Project Number H.002320

Sullivan Road (Wax-Hooper) LA 3034 East Baton Rouge Parish

Dear Sir or Madam:

Please provide our office with information concerning cultural resources located near the project area or a cultural resource report on this area.

Should you have any questions, please contact Mrs. Dana Masters, THPO Officer/Cultural Director, at 318-992-1205 or danamasters@aol.com.

Sincerely

Dana Masters

THPO/ Cultural Director

Council Member



fizikana. Ausy Kamy inches@iva.pode

LADOTD project H.002320 - online submittal error

1 messaga

Stacie Palmer <Stacie.Palmer@la.gov>
To: "amy_trahan@fws.gov" <amy_trahan@fws.gov>

Thu, Nov 14, 2013 at 11:06 AM

Amy, per our phone conversation here is the generated document for your review and stamp.

Thank you,

Stacie

Stacie Palmer

Environmental Impact Specialist DCL

Department of Transportation and Development

Phone 225-242-4517

SOV H.002320.pdf 162K

This project has been reviewed for effects to Federal trust resources under our jurisdiction and currency protected by the Endangered Spycies Act of 1818 (Act). The project, as proposed,

Will have no stact on Indea asources

Is not likely to adversely blied those issources.
If finding fulfile the require poits under Section 2(a)(2) of the Act.

Acting Supervisor

Louisinne Field Office U.S. Fish and Wildlife Service

- -



UNITED STATES ENVIRONMENTAL PROTECTION AGENCY

REGION 6 1445 ROSS AVENUE, SUITE 1200 DALLAS TX 75202-2733

November 25, 2013

Ms. Noel A. Ardoin Environmental Engineer Administrator LA DOTD P.O. Box 94245 Baton Rouge, LA 70804-9245

Dear Ms. Ardoin:

We have received your November 7, 2013, letter requesting our evaluation of the potential environmental impacts which might result from changes to a previously approved project:

Widen Road Sullivan Road from Wax Road to Hooper Road STP No. H.002320 FAP No. H002320 East Baton Rouge Parish, Louisiana

The project, proposed for financial assistance through the Louisiana Department of Transportation and Development funds, is located on the Southern Hills aquifer system which has been designated a sole source aquifer by the EPA. Based on the information provided for the project, we have determined that the project, as proposed, should not have an adverse effect on the quality of the ground water underlying the project site.

This approval of the proposed project does not relieve the applicant from adhering to other State and Federal requirements, which may apply. This approval is based solely upon the potential impact to the quality of ground water as it relates to the EPA's authority pursuant to Section 1424(e) of the Safe Drinking Water Act.

If you did not include the parish, project description, project location or the federal funding agency, please do so in future Sole Source Aquifer correspondence.

If you have any questions on this letter or the sole source aquifer program please contact me at (214) 665-7133.

Sincerely yours,

Michael Bechdol, Coordinator Sole Source Aquifer Program

Ground Water/UIC Section

cc:

Jesse Means, LDEQ

Appendix **E**

106 Coordination



JAY DARDENNE
LIEUTENANT GOVERNOR

State of Conisiana

OFFICE OF THE LIEUTENANT GOVERNOR
DEPARTMENT OF CULTURE, RECREATION & TOURISM
OFFICE OF CULTURAL DEVELOPMENT
DIVISION OF ARCHAEOLOGY

CHARLES R. DAVIS

PAM BREAUX ASSISTANT SECRETARY

March 10, 2015

Noel Ardoin Environmental Engineer Administrator LA DOTD Environmental Section PO Box 94245 Baton Rouge, LA 70804-9245

Re: Draft Report

LA Division of Archaeology Report No. 22-4896

Phase I Cultural Resources Survey of Sullivan Road (Wax Road – Hooper Road), East
Baton Rouge Parish, Louisiana (State Project No. H. 002320, F.A. P No. H002320)

Dear Mr. Ardoin:

We acknowledge receipt of your letter dated 9 March 2015 and two copies of the above-referenced report. We have completed our review of this report and have the following comments.

- The survey dates contained in your transmittal letter are different from the ones mentioned in your report. Should it be 2013 or 2014?
- There is an asterisk in your Figure 4, but no explanation.

We concur that standing structures 17-01761 (Old Central Middle School Gymnasium) and 17-01762 (Old Central Middle School Main Buildings) are both eligible for inclusion on the National Register of Historic Places. We concur that no historic properties will be impacted by this project. Our office has no further concerns for this project.

We look forward to receiving two bound copies of the final report, along with a pdf of the report. If you have any questions, please contact Paul French in the Division of Archaeology by email at pfrench@crt.la.gov or by phone at 225-342-8166.

Sincerely,

Pam Breaux

State Historic Preservation Officer

PB:phf

Appendix **F**

Letter from City of Central Regarding Bike Paths



13421 Hooper Rd., Ste 9 Central, LA 70818-2900 225-261-5255 (office) 225-261-0811 (fax) www.centralgov.com

David Barrow Chief Administrative Officer (225) 261-5255

Mr. Trey Jesclard Assistant Road Design Administrator Louisiana Department of Transportation and Development P.O. Box 94245 Baton Rouge, LA 70804

Re: H.002320 Sullivan Rd

Dear Mr. Jesclard:

At the first Environmental Assessment public meeting regarding project H.002320 (Sullivan Rd – Wax to Hooper), I inquired on behalf of the city of Central on the feasibility of adding bicycle lanes to this project to comply with our Master Street Plan. However, since that time, the city of Central has been working with BREC to develop off-road bicycle trails and paths through the community.

One such off-road bicycle path would connect near the Hooper/Sullivan intersection and travel south towards Wax Rd to near Central High School and nearby BREC parks. As a result, we feel this new proposed off-road path would provide a more scenic and safer path than a bicycle lane along the heavily traveled Sullivan Rd and would serve the needs of the community greater.

Therefore, I would like to officially withdraw my previous request of consideration of bicycle lanes along this proposed project route on Sullivan Rd. If you have any questions, please feel free to give me a call.

Yours truly.

David Barrow

Chief Administrative Officer

Appendix **G**

FHWA Correspondence



Office of Engineering Project Development Division Section 24 Road Design PO Box 94245 | Baton Rouge, LA 70804-9245 Phone: 225-379-1445

Bobby Jindal, Governor Sherri H. LeBas, P.E., Secretary

April 29, 2013

Mr. Charles "Wes" Bolinger Division Administrator Federal Highway Administration Louisiana Division 5304 Flanders Drive, Suite A Baton Rouge, LA 70808

Attn: Mr. Carl Highsmith

Re: H.002320 Sullivan Rd (Wax –Hooper)

LA 3034- East Baton Rouge Parish

Dear Mr. Bolinger,

On Thursday, April 25, 2013, DOTD hosted a meeting with Mr. Robert Mahoney and Mr. James Hall from your office to discuss the Sullivan Rd (Wax – Hooper) project. In attendance from DOTD were Mr. Kevin Szatmary, Ms. Kia White (both from Real Estate Section). Ms. Jan Grenfell, Ms. Cyndi Bowman, Mr. Shawn Luke (all from Environmental Section) and myself the project manager for this project.

The project was initially planned to be a state funded only project which will widen Sullivan Road from 2 lanes to 4 lanes. Ultimately, it will be a continuation of East Baton Rouge's Central Throughway project as well as their Sullivan Road project. Both of these projects are currently under construction, and I have attached a map showing the general vicinity of the area.

In February of this year, I realized that federal funds would be required to complete the construction of the project due to current state budget constraints. This is after I had set up state only budget to begin the right of way process. At that time I questioned Mr. Szatmary about the potential to employ an Everyday Counts Initiative, Flexibilities in Right of Way, which may allow DOTD to continue the acquisition process with state only funds simultaneously with going through the NEPA process. Mr. Szatmary discussed the possibility with Mr. Hall and it was DOTD's impression that as long as state funds were used and the NEPA process was not biased by any acquired right of way, then the right of way process and the environmental process could occur concurrently.

As DOTD was about to engage FHWA in the NEPA process, I requested that a meeting between the Environmental group and the Real Estate group be set up to communicate and verify DOTD's impression that our proposal would be acceptable to FHWA. During the meeting, Mr. Hall reiterated that he thought that it would be acceptable with FHWA to let the real estate and environmental processes occur concurrently as long as DOTD used state funds for right of way. On the other hand, Mr. Mahoney was less sure that the processes could run concurrently.

State Project H.002320 Sullivan Rd (Wax – Hooper) April 29, 2013 Page 2 of 2

Due to the facts that:

DOTD has the state funds to purchase the right of way,

DOTD is willing to commit that the NEPA process will not be biased because of purchased right of way,

DOTD would be willing to only purchase property amicably until the NEPA process is completed,

And scheduling factors due to the near completion of East Baton Rouge's Central Throughway and Sullivan Road projects,

I am requesting your approval to allow the Right of Way and NEPA processes to occur concurrently without jeopardizing the use of federal funds for the construction phase of the project.

Please contact me if you have any questions or require additional information.

Sincerely,

Chad Winchester, P.E.

Road Design Engineer Administrator

Charles "Trey" Jesclard, P.E.

Charles Jenlind

Asst. Road Design Engr. Admin.

Attachment

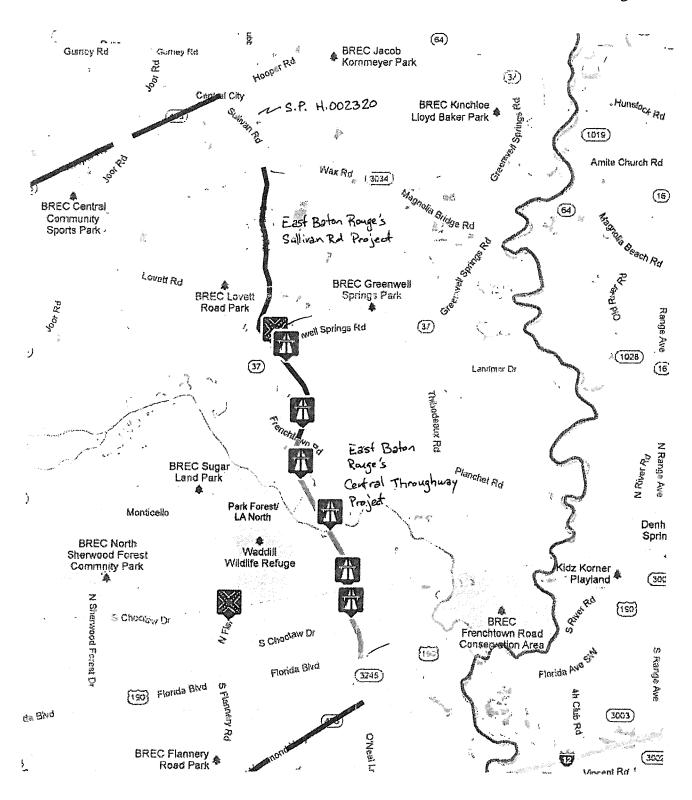
cc:

Mr. Robert Mahonev

Mr. James Hall

Mr. Kevin Szatmary

Ms. Cyndi Bowman√



Coogle

Map data ©2013 Google



FHWA Louisiana Division Office

June 5, 2013

5304 Flanders Drive, Suite A Baton Rouge, Louisiana 70808 (225) 757-7600 (225) 757-7601 Fax

In Reply Refer To: HDA-LA

Sherri H. LeBas, P.E. Secretary Louisiana Department of Transportation and Development Baton Rouge, LA

Subject: H.002320 Sullivan Road (Wax-Hooper)

LA 3034 – East Baton Rouge Parish

Attention: Charles "Trey" Jesclard, P.E.

Dear Ms. LaBas:

We received your April 29, 2013, letter regarding Project H.002320. We are approving your request to allow the Right of Way and NEPA processes to occur concurrently without jeopardizing the use of federal funds for the construction phase of the project.

This approval is allowed under MAP 21, section 1302 (d) 3 (A) and (B) with the following stipulations:

- `(3) STATE CERTIFICATION- A State requesting Federal funding for an acquisition of a real property interest shall certify in writing, with concurrence by the Secretary, that--
- `(A) the State has authority to acquire the real property interest under State law; and
- `(B) the acquisition of the real property interest--
- `(i) is for a transportation purpose;
- `(ii) will not cause any significant adverse environmental impact;
- `(iii) will not limit the choice of reasonable alternatives for the project or otherwise influence the decision of the Secretary on any approval required for the project;
- `(iv) does not prevent the lead agency from making an impartial decision as to whether to accept an alternative that is being considered in the environmental review process;
- `(v) is consistent with the State transportation planning process under section 135;
- `(vi) complies with other applicable Federal laws (including regulations);

`(vii) will be acquired through negotiation, without the threat of condemnation; and

'(viii) will not result in a reduction or elimination of benefits or assistance to a displaced person required by the Uniform Relocation Assistance and Real Property Acquisition Policies Act of 1970 (42 U.S.C. 4601 et seq.) and title VI of the Civil Rights Act of 1964 (42 U.S.C. 2000d et seq.).

If you need any additional information, please contact James R. Hall, Real Officer at 225 757-7625.

Sincerely yours,

Digitally signed by Carl

Digitally signed by Carl
Highsmith
DN: cn=Carl Highsmith, o, ou,
email=carl.highsmith@dot.go
v, c=US
Date: 2013.06.07 14:08:54
-05'00'

Carl M. Highsmith

Project Delivery Team Leader

cc: Mr. Chad Winchester, LDOTD Mr. Hubert Graves, LDOTD